

Local Plan 2031 Part 2

Publication Version Representation Form

	- 4	•
\boldsymbol{L}	_	
1	C I	

(For official use only)

Name of the Local Plan to which this representation relates:

Vale of White Horse Local Plan 2031 Part 2

Please return by 5pm on Wednesday 22 November 2017 to: Planning Policy, Vale of White Horse District Council, 135 Eastern Avenue, Milton Park, Milton, Abingdon, OX14 4SB or email planning.policy@whitehorsedc.gov.uk

This form has two parts:

Part A - Personal Details

Sharing your details: please see page 3

Part B – Your representation(s). Please fill in a separate sheet for each representation you wish to make.

Part A

1. Personal Details* *If an agent is appointed, please comple	ete only the Title, Name and Organisation	2. Agent's Details (if applicable)
boxes below but complete the full conta	ct details of the agent in 2.	
Title		Mr
First Name		Nathan
Last Name		McLoughlin
Job Title (where relevant)		Director
Organisation representing (where relevant)	Webbpaton	
Address Line 1		McLoughlin Planning
Address Line 2		North Warehouse
Address Line 3		Gloucester Docks
Postal Town		Gloucester
Post Code		GL1 2FB
Telephone Number		0773 682 1475
Email Address		nathan.mcloughlin@mplanning.co.uk

Part B – Please use a separate sheet for each representation

Name or organisation: McLoughlin Planning (on behalf of Webbpaton)

3. To which	n part of the	e Local Pla	n does this r	epreser	ntation relat	e?	
Paragraph		Policy		Policie	s Map		
4. Do you	consider th	e Local Pla	n is: (<i>Please</i>	tick as a	appropriate)		
4. (1) Legall	y compliant			Yes		No	
4. (2) Sound	i			Yes		No	
4. (3) Comp	iles with the	Duty to Coo	operate	Yes		No	
5. Please proof or is unsoun possible. If you wish to compliance comments.	d or fails to o support tl	comply wi	th the Duty t	o Coop soundn	erate. Pleasess of the L	se be as ocal Pla	precise as
Please see atta	ached docur	nents.	(Cont	inue on	page 4 /exp	and box i	f necessary)
			(00		page . , exp	<u> </u>	
6. Please set out what modification(s) you consider necessary to make the Local Plan legally compliant or sound, having regard to the matter you have identified at 5 above. (NB Please note that any non-compliance with the duty to cooperate is incapable of modification at examination). You will need to say why this modification will make the Local Plan legally compliant or sound. It will be helpful if you are able to put forward your suggested revised wording of any policy or text. Please be as precise as possible.							
Please see atta	ached docur	nents.	,_				
			(Con	tinue on	page 4 /exp	and box	if necessary)

Please note your representation should cover succinctly all the information, evidence and supporting information necessary to support/justify the representation and the suggested modification, as there will not normally be a subsequent opportunity to make further representations based on the original representation at publication stage.

After this stage, further submissions will be only at the request of the Inspector, based on the matters and issues he/she identifies for examination.

	representation is seeking a mode at the oral part of the examination	•	u consider it nec	essary to
	No, I do not wish to participate at the oral examination	x pa	es, I wish to rticipate at the all examination	
•	rish to participate at the oral part o er this to be necessary:	f the examinati	on, please outline	why
Please see a	ttached documents.			
	e the Inspector will determine the mo ted that they wish to participate at the			se who
Signature:		Date:	22/11/2017	
Sharing your personal details Please be aware that, due to the process of having an Independent Examination, a name and means of contact is required for your representation to be considered. Respondent details and representations will be forwarded to the Inspector carrying out the examination of the Local Plan after the Publicity Period has ended. This data will be managed by a Programme Officer who acts as the point of contact between the council and the Inspector and respondents and the Inspector.				
Representations cannot be treated as confidential and will be published on our website alongside your name. If you are responding as an individual rather than a company or organisation, we will not publish your contact details (email / postal address and telephone numbers) or signatures online, however the original representations are available for public viewing at our council office by prior appointment. All representations and related documents will be held by Vale of White Horse District Council for a period of 6 months after the Local Plan is adopted.				
Would you	like to hear from us in the future?			
I would like	to be kept informed about the progre	ss of the Local F	Plan	x
I would like	to be added to the database to receive	ve general plann	ing updates	x
Please do r	ot contact me again			

relevant questions in this form. You must state which questions relates to.	on your comment

Alternative formats of this form are available on request. Please contact our customer service team on 01235 422600 (Text phone users add 18001 before you dial) or email planning.policy@whitehorsedc.gov.uk

Please return this form by 5pm on Wednesday 22 November 2017 to: Planning Policy, Vale of White Horse District Council, 135 Eastern Avenue, Milton Park, Milton, Abingdon, OX14 4SB or email planning.policy@whitehorsedc.gov.uk



REPRESENTATIONS STATEMENT

In respect of:

Vale of White Horse Local Plan Part 2 – Publication Version

At:

Land at Longcot

On behalf of:

Webbpaton

Contents Page

1.0	Introduction2
2.0	Representation on the Local Plan Part 2 Policies3
3.0	Site Allocation Statement8

1.0 Introduction

- 1.1. McLoughlin Planning is instructed by Webbpaton to make submissions of the Vale of White Horse Local Plan Part 2 (Publication Version) in respect of its land and development interests at Longcot. The red line site location plan is attached as Appendix A. Webbpaton's aim is to have this site allocated for housing development.
- 1.2. This Document is structured as follows:
 - Section 2 Representations on the Local Plan Part 2
 - Sections 3 Site Allocation Statement



2.0 Representation on the Local Plan Part 2 Policies

Chapter 1 Introduction

- 2.1. At this stage, Webbpaton still considers that there is greater need for clarity in the Plan as to its relationship between Part 2 and the Adopted Part 1. In the earlier stages of the Part 1 process, it was clear that the Council's approach was to have Part 2 as a supporting DPD to Part 1. Therefore, in terms of a chain of conformity, there was a need for Part 2 to comply with the provisions of Part 1.
- 2.2. In these earlier stages, Part 2 was anticipated to be a small site allocations DPD, dealing with non-strategic (i.e. sub 200 dwelling) development sites in village locations. However, it is clear from the EiP and subsequent Inspector's Report that this original aspiration has been distorted by the need for Part 2 to now address the issue of Oxford's unmet need and the duty on Vale to co-operate with Oxford in meeting this need. Webbpaton considers the approach and allocations made contrary to the original purpose of Part 2.

Chapter 2 Additional Sites and Sub-Area Strategies

- 2.3. Webbpaton has concerns about the approach of the Plan. There is a requirement for the Plan to be prepared in accordance with the Local Development Scheme; with PAS guidance on the matter identifying a need that the Plan's listing and description in the LDS matches the document concerned (PAS self assessment checklist – stage 5 submission).
- 2.4. In terms of the LDS for Part 2, the most recent version of the document is the September 2016 version, available on the Council's website. It should be noted that at the time of the consultation exercise on Part 2, there is no more up-to-date version of the LDS available. Page 4 of the LDS sets out the role and subject of Part 2. Aside from setting out how the Council proposes to meet Oxford's Unmet Need, it goes onto state that:

"This document will also contain policies for the part of Didcot Garden Town that lies within the Vale of White Horse District and detailed development management policies to complement the Local Plan Part 1, replacing the saved policies of the Local Plan 2011, and allocating smaller development sites for housing and other uses"

2.5. Reference is clearly made in the document to "smaller development sites".



2.6. Against this backdrop, it is necessary to consider the relationship between Part 1 and Part 2. Paragraph 2.3 of Part 2 sets out the three main strands to the spatial strategy set out in Part 1. In the respondents case, its land at Longcot should be seen in the context of the third strand:

"Promoting thriving villages and rural communities whilst safeguarding the countryside and village character"

2.7. Whilst not referenced in Part 2, Figure 4.1 of Part 1 expands on this key strand by stating that the above objective will be met by, inter alia:

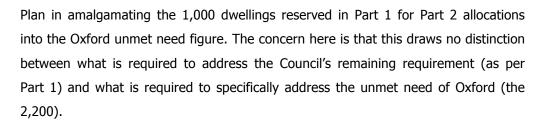
"Identifying appropriate housing requirements for the rural areas to inform neighbourhood plans or the Local Plan 2031 Part 2"

- 2.8. This sets out a clear commitment for the Part 2 process to review the housing requirements for the rural area. There then follows a pledge to focus development at larger villages to help maintain their vitality and sustainability. Webbpaton's position is that Part 2 simply does not perform this task and as a result is not consistent with the Part 1 document. The need for consistency between Part 1 and Part 2 is critical to the Plan's soundness in that Part 1 sets the overall development strategy and a portfolio of strategic development sites to meet the Vale's Objectively Assessed Needs and Part 2 has a limited brief in providing sites for Oxford's Unmet need (as set out in Part 1) and providing sites for the balance of the Vale's housing requirement not allocated in Part 1. In this respect, Part 2 is a daughter document to Part 1. Webbpaton's position is that Part 2 only seeks to make a handful of allocations at a handful of locations and at a level which is more reflective with the strategic approach adopted in Part 1. It is the Webbpaton's position that the Plan is unsound in its approach in that it is not consistent with Part 1 and fails the test of being consistent with the Local Development Scheme (September 2016).
- 2.9. To address Webbpaton's concern about soundness and the LDS, a new paragraph should be inserted into the document (suggested at 2.8) to read:
 - "This Part 2 plan will support the above objective by making a range of housing allocations to meet Oxford's Unmet need as well as the requirements for "smaller development sites" arising from Part 1. This includes housing at green belt village locations."

Core Policy 4A

2.10. In general terms Webbpaton supports the need for Part 2 to make additional housing allocations to meet Oxford's unmet need. However it objects to the approach of the





- 2.11. Whilst Webbpaton supports the need for Part 2 to make additional housing allocations, it is a criticism of Part 2 of the Local Plan that it effectively focuses new development on only a handful of locations within the Abingdon-on-Thames and Oxford Fringe Sub-Area and the South East Vale Sub-Area. This is clearly contrary to the "key strand" set out in Figure 4.1 of Part 1 in providing housing in rural areas and is compounded by the fact that Part 2 fails to allocate any further housing within the Western Vale Sub-Area. This undermines the ability of smaller settlements to accommodate modest levels of growth to support the vitality of settlements in accordance with paragraph 55 of the Framework. Furthermore, it should also be noted that paragraph 55 of the Framework recognises that where there are groups of smaller settlements, development in one village may support services in a village nearby.
- 2.12. With regards to the Councils need to maintain a 5-year housing land supply, it is noted from the Council's annual 5-year housing land supply statement (paragraph 4.5) that all allocations from Part 2 are discounted because they are yet to demonstrate that they are deliverable. By the same token, it is noted that there are a number of Part 2 allocations assumed to commence delivery within 5 years. Webbpaton questions the apparent conflict between the two approaches.

Housing Target

- 2.13. Webbpaton wishes to raise the following concerns about the soundness of the housing table on page 26 of Part 2.
- 2.14. To start, Core Policy 4 of Part 1 sets out a housing target for the District for at least 20,560 homes to be delivered in the plan period between 2011 and 2031. This figure is made up of:
 - 12,495 dwellings will be delivered through strategic allocations.
 - 1,000 dwellings remain to be identified through the Local Plan 2031 Part 2 or Neighbourhood Development Plans.
 - 840 windfalls.



2.15. The table in Policy 4a identifies a target of 22,760. This equates to the 12,495 + 2,200 (Oxford's unmet need). Whilst a supply of housing over and above the housing target for the District is welcomed, Webbpaton is concerned about how the 1,000 dwellings in Part 1 Core Policy 4 will be accommodated in Part 2. In conjunction with other representations, there is a need to set out how the 1,000 dwellings from Part 1 are being accommodated and how these are providing for the original objective of meeting the requirement set out in Figure 4.1 of Part 1.

Core Policy 8b Dalton Barracks

- 2.16. Webbpaton considers the allocation of the site to be unsound as it fails to be effective in that it will not deliver housing to the levels anticipated by the Plan, during the Plan period.
- 2.17. In terms of the deliverability of the site, whilst further information has been provided about the delivery rates from the site, of the site assuming that it is successfully allocated, questions have to be raised in respect of its deliverability within the Plan period and therefore the soundness of the Plan in that:
 - It makes no account of the timetable to adopt the Local Plan or subsequent SPD.
 - It does not take into account the time to prepare and submit a planning application, along with the time required to determine the application and any subsequent judicial review period.
 - It is understood that the MoD will vacate the site in 2029. However, there is no information about how the site is phased to ensure that development can commence notwithstanding a military presence in the intervening period.
 - No data is provided about the deliverability of the site, in that is it owned by a developer or a land promoter who will need to sell the site to a developer. If it is the latter, what assumptions are made about the timetable for running such a sales exercise? Experience of the MoD Ashchurch Site in Tewkesbury Borough has highlighted the sometimes 'fickle' nature of the MoD where long-standing redevelopment proposals are rendered redundant because of the MoD's desire to maintain a site for operational purposes.
 - Time taken to prepare and submit reserved matters application by the house builder concerned. Based on industry research, it is understood that a site of this size would not start delivering housing until 4 to 5 years after the point that outline planning permission is granted.



- The need for infrastructure and the timetable of that delivery. It is clear from the
 Appendix site template that there area number of significant highways, ecology
 and other environmental issues which need to be assessed in any application,
 along with setting out exactly the level of infrastructure required to support the
 site's development.
- The evidence supporting the allocation is weakened by the Policy's requirements for a series of technical studies to support any planning application. Part 2's supporting "Topic Papers" do not provide sufficient evidence that the true nature and extent of the level of infrastructure required to support the development has been yet properly considered. The County Council response on p 161 of the consultation statement is notable in that it considers "site delivery is overoptimistic". As a major partner in seeing the site come forward, the OCC response raises serious question marks about the timing of delivery.
- 2.18. As a result of the above, whilst the site may make an important contribution to housing numbers, given the above, it cannot be seen as making any meaningful contribution to housing land supply.

Changes Sought

2.19. Deletion of Dalton Barracks policy and consequential amendments to Figure 2.2 and other related planning policies.



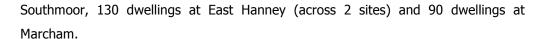
3.0 Site Allocation Statement

- 3.1. Webbpaton's position is that the purpose of this statement is to set out the case for the development of its land at Longcot. The red line site location plan is attached, as **Appendix A**. Webbpaton's aim is to have the site allocated for housing development. In seeking the allocation of this site for housing, this part of the statement covers the following:
 - The need for housing in Longcot.
 - The technical merits of the site.
- 3.2. Each is addressed in turn below.

The need for housing in Longcot

- 3.3. Longcot is situated in the Western Vale Sub-Area and is classified as a 'Smaller Village' in Part 1 of the Local Plan. Whilst Longcot is classed as a smaller village, it contains a good level of services and facilities, including a primary school, a place of worship, a public house, a library, a village hall and employment opportunities. The village is also served by a bus service. Longcot is also located in close proximity to Shrivenham and therefore has good access its range of employment, services and facilities as a higher order settlement.
- 3.4. As set out previously, it is a criticism of Part 2 of the Local Plan that it effectively focuses new development on only a handful of locations within the Abingdon-on-Thames and Oxford Fringe Sub-Area and the South East Vale Sub-Area. This is clearly contrary to the "key strand" set out in Figure 4.1 of Part 1 in providing housing in rural areas and is compounded by the fact that Part 2 fails to allocate any further housing within the Western Vale Sub-Area.
- 3.5. Serious questions have been raised regarding Dalton Barracks' ability to deliver housing in an appropriate timeframe and therefore may not make any meaningful contribution to housing land supply within the Plan period. If this is the case, additional allocations will be required.
- 3.6. In this scenario, given the housing strategy set out in Part 1 of the Plan, the only option would be to direct this balance to the larger villages in the Abingdon-on-Thames and Oxford Fringe Sub-Area and the South East Vale Sub-Area. Within these Sub-Areas, Part 1 of the Local Plan already allocates 280 dwellings at Kingston Bagpuize with Southmoor and 510 dwellings at Radley. In addition to this, Part 2 of the Local Plan now proposes a further 600 dwellings at Kingston Bagpuize with





- 3.7. Further allocations at these locations could be overwhelming, especially since the combined allocation at Kingston Bagpuize with Southmoor (880 dwellings) is akin to a large strategic allocation. This could seriously affect the social cohesion of these settlements if too much housing is provided in such a relatively short period of time. Furthermore, the Green Belt and Area of Outstanding Natural Beauty designations present in these Sub Areas place significant constraints to further development at Radley, Kennington and East Hanney.
- 3.8. A modest allocation at Longcot would relieve some of the pressures on the other larger villages within the Abingdon-on-Thames and Oxford Fringe Sub-Area and the South East Vale Sub-Area. It would also allow Longcot to accommodate a modest level of growth to support its vitality in accordance with paragraph 55 of the Framework.

Technical merits of the site

3.9. The land itself is located to the rear of existing properties which front onto King's Lane. It is not subject to any formal landscape designation, there are no overriding ecological constraints and the site is not at an unacceptable risk of flooding. The site would be accessed directly off King's Lane where suitable visibility spays can be provided commensurate with the traffic speeds. Furthermore, any development of the site would be well related to the existing built area of the settlement and would not be out of character with the surrounding area.

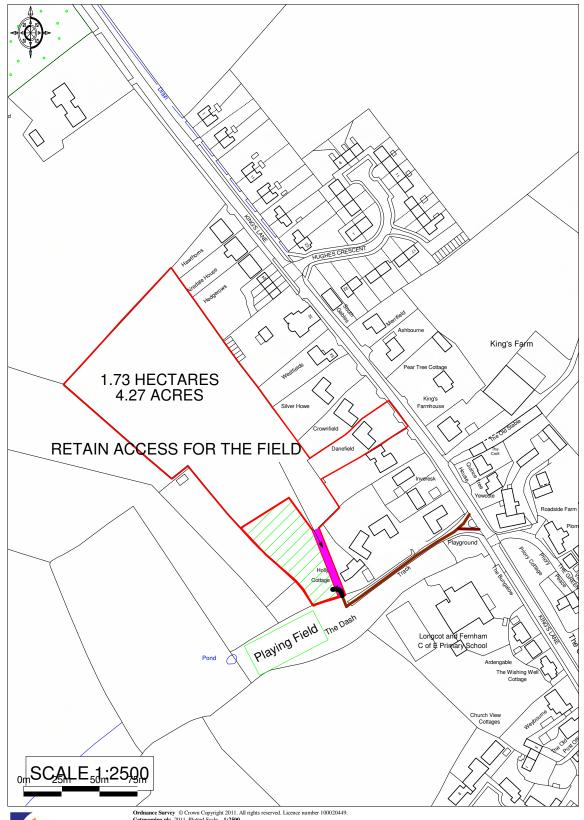
Conclusions

3.10. The purpose of this Section has been to set out Webbpaton's position and in accordance with the evidence base; Webbpaton's site at Longcot should be allocated for housing.





McLoughlin Planning North Warehouse Gloucester Docks Gloucester GL1 2FB 01452 835 614 www.mplanning.co.uk



Promap[®]

CHANGE OF USE OUTLINED AND CROSS HATCHED GREEN