

Statement of Qualifications and Limitations

The attached Report (the "Report") has been prepared by AECOM Infrastructure & Environment UK Ltd. ("AECOM") for the benefit of the Client ("Client") in accordance with the agreement between AECOM and Client, including the scope of work detailed therein (the "Agreement").

The information, data, recommendations and conclusions contained in the Report (collectively, the "Information"):

- is subject to the scope, schedule, and other constraints and limitations in the Agreement and the qualifications contained in the Report (the "Limitations");
- represents AECOM's professional judgement in light of the Limitations and industry standards for the preparation of similar reports:
- may be based on information provided to AECOM which has not been independently verified;
- has not been updated since the date of issuance of the Report and its accuracy is limited to the time period and circumstances in which it was collected, processed, made or issued;
- must be read as a whole and sections thereof should not be read out of such context;
- · was prepared for the specific purposes described in the Report and the Agreement; and
- in the case of subsurface, environmental or geotechnical conditions, may be based on limited testing and on the assumption that such conditions are uniform and not variable either geographically or over time.

AECOM shall be entitled to rely upon the accuracy and completeness of information that was provided to it and has no obligation to update such information. AECOM accepts no responsibility for any events or circumstances that may have occurred since the date on which the Report was prepared and, in the case of subsurface, environmental or geotechnical conditions, is not responsible for any variability in such conditions, geographically or over time.

AECOM agrees that the Report represents its professional judgement as described above and that the Information has been prepared for the specific purpose and use described in the Report and the Agreement, but AECOM makes no other representations, or any guarantees or warranties whatsoever, whether express or implied, with respect to the Report, the Information or any part thereof.

Without in any way limiting the generality of the foregoing, any estimates or opinions regarding probable construction costs or construction schedule provided by AECOM represent AECOM's professional judgement in light of its experience and the knowledge and information available to it at the time of preparation. Since AECOM has no control over market or economic conditions, prices for construction labour, equipment or materials or bidding procedures, AECOM, its directors, officers and employees are not able to, nor do they, make any representations, warranties or guarantees whatsoever, whether express or implied, with respect to such estimates or opinions, or their variance from actual construction costs or schedules, and accept no responsibility for any loss or damage arising therefrom or in any way related thereto. Persons relying on such estimates or opinions do so at their own risk.

Except (1) as agreed to in writing by AECOM and Client; (2) as required by-law; or (3) to the extent used by governmental reviewing agencies for the purpose of obtaining permits or approvals, the Report and the Information may be used and relied upon only by Client.

AECOM accepts no responsibility, and denies any liability whatsoever, to parties other than Client who may obtain access to the Report or the Information for any injury, loss or damage suffered by such parties arising from their use of, reliance upon, or decisions or actions based on the Report or any of the Information ("improper use of the Report"), except to the extent those parties have obtained the prior written consent of AECOM to use and rely upon the Report and the Information. Any injury, loss or damages arising from improper use of the Report shall be borne by the party making such use.

This Statement of Qualifications and Limitations is attached to and forms part of the Report and any use of the Report is subject to the terms hereof.

AECOM: 2015-04-13

© 2009-2015 AECOM Infrastructure & Environment UK Ltd. All Rights Reserved.

Quality information

Prepared by	Checked by	Approved by
Graeme Down	James Riley	James Riley
Senior Ecologist	Associate	Associate

Revision History

Revision	Revision date	Details	Authorized	Name	Position
Draft	V1 January 2017		JR	James Riley	Associate
Updated draft	V2 September 2017		JR	James Riley	Associate
Further updates	V3 September 2017		JR	James Riley	Associate
Final draft	V4 October 2017		JR	James Riley	Associate
Final	V5 February 2018		JR	James Riley	Associate

Distribution List				
# Hard Copies	PDF Required	Association / Company Name		

Prepared for:

Vale of White Horse District Council 135 Eastern Avenue, Milton Park, Abingdon. OX14 4SB.

Prepared by:

AECOM

Midpoint, Alencon Link, Basingstoke. RG21 7PP

Printed on environmentally responsible paper. Made from 100% recycled post-consumer waste.

Table of Contents

1.	Introduction	6
1.2.	Legislative Context	6
1.3.	Vale of White Horse District	7
2.	Methodology	9
2.1	Introduction	9
2.2	Stage 1 – The Likely Significant Effects Test	10
2.3	Appropriate Assessment and Mitigation	10
2.4	Confirming Other Plans or Projects that may act In Combination	12
3.	Pathways of Impact	14
3.1	Introduction	14
3.2	Other Relevant Supporting Spatial Studies	14
3.3	Recreational Pressure	14
3.4	Atmospheric pollution	16
3.5	Water abstraction	19
3.6	Water quality	20
4.	Screening of Local Plan Part 2 Policies	22
4.1	Introduction	22
5.	Cothill Fen SAC	29
5.1	Introduction	29
5.2	Features of European Interest	29
5.3	Conservation objectives	29
5.4	Key environmental conditions	30
5.5	Potential effects of the plan	30
6.	Hackpen Hill SAC	36
6.1	Introduction	36
6.2	Features of European Interest	36
6.3	Condition Assessment	36
6.4	Key Environmental Conditions	37
6.5	Potential Effects of the Plan	37
7.	Little Wittenham SAC	39
7.1	Introduction	39
7.2	Features of European Interest	39
7.3	Condition Assessment	39
7.4	Key Evironmental Conditions	40
7.5	Potential Effects of the Plan	40
7.6	Conclusion	40
8.	Oxford Meadows SAC	41
8.1	Introduction	41
8.2	Features of European Interest	41
8.3	Condition Assessment	41
8.4	Key Environmental Conditions	42
8.5	Potential Effects of the Plan	42
9.	Conclusion	49

1. Introduction

- 1.1.1. AECOM was appointed by Vale of White Horse District Council (VoWH) to assist the Council in undertaking a Habitats Regulations Assessment (HRA) of the emerging Local Plan 2031 Part 2 (LPP2). The objective of the assessment was to identify any aspects of the LPP2 that would have the potential to cause a likely significant effect on Natura 2000 sites (Special Areas of Conservation (SACs), Special Protection Areas (SPAs)) and Ramsar sites, either in isolation or in combination with other plans and projects, and to devise appropriate mitigation strategies where such effects were identified. These sites are referred to collectively in this Report as "European Sites".
- 1.1.2. The UK is bound by the terms of the Habitats Directive (92/43/EEC). Under Article 6(3) of the Habitats Directive, an appropriate assessment is required where a plan or project is likely to have a significant effect upon a European Site, either individually or in combination with other projects. The Directive is implemented in the UK by the Conservation of Habitats and Species Regulations 2010 (as amended) (the Habitats Regulations).
- 1.1.3. The Vale of White Horse District Council Local Plan 2031 Part 1 (LPP1) was adopted on 14th December 2016. The LPP1 sets the strategic policies and identifies strategic sites for housing, employment and supporting infrastructure required in the district up to 2031.
- 1.1.4. The LPP2 therefore exists within the context already set by LPP1 and will set:
 - policies and locations for new housing to meet the Vale's proportion of Oxford's housing need, which cannot be met within the City boundaries, as agreed by the Oxford Growth Board
 - policies for the part of Didcot Garden Town that lies within the Vale of White Horse District
 - detailed development management policies to complement the strategic policies set out in the Part 1 plan and replace the remaining saved policies of the Local Plan 2011, where appropriate, and
 - additional development site allocations to address the agreed quantum of Oxford's unmet housing need to be addressed within the Vale and to support the achievement of sustainable development.

1.2. Legislative Context

1.2.1. The need for an assessment of impacts on Natura 2000 sites is set out within Article 6 of the Habitats Directive, and transposed into UK law by the Habitats Regulations. The ultimate aim of the Habitats Directive is to "maintain or restore, at favourable conservation status, natural habitats and species of wild fauna and flora of Community interest" (Article 2(2)). This aim relates to habitats and species, not the European Sites themselves, although the European Sites have a significant role in delivering favourable conservation status.

- 1.2.2. The Habitats Directive applies the precautionary principle to European Sites. Consent should only be granted for plans and projects once the relevant competent authority has ascertained that there will be no adverse effect on the integrity of the European Site(s) in question. Where an appropriate assessment has been carried out and results in a negative assessment, or if uncertainty remains over the significant effect, consent will only be granted if there are no alternative solutions and there are imperative reasons of over-riding public interest (IROPI) for the development and compensatory measures have been secured.
- 1.2.3. In order to ascertain whether or not site integrity will be affected, an assessment should be undertaken of the plan or project in question. The competent authority is entitled to request the applicant to produce such information as the competent authority may reasonably require for the purposes of the assessment, or to enable it to determine whether an appropriate assessment is required.
- 1.2.4. All the European sites mentioned in this document are shown in Figure 1. In order to ascertain whether or not site integrity will be affected, a HRA should be undertaken of the plan or project in question.

Box 1. The legislative basis for Appropriate Assessment

Habitats Directive 1992

Article 6 (3) states that:

"Any plan or project not directly connected with or necessary to the management of the site but likely to have a significant effect thereon, either individually or in combination with other plans or projects, shall be subject to appropriate assessment of its implications for the site in view of the site's conservation objectives."

Conservation of Habitats and Species Regulations 2010

The Regulations state that:

"A competent authority, before deciding to ... give any consent for a plan or project which is likely to have a significant effect on a European site ... shall make an appropriate assessment of the implications for the site in view of that sites conservation objectives... The authority shall agree to the plan or project only after having ascertained that it will not adversely affect the integrity of the European site".

1.2.5. Over the years, 'Habitats Regulations Assessment' has come into wide currency to describe the overall process set out in the Habitats Regulations from screening through to identification of Imperative Reasons of Overriding Public Interest (IROPI). This has arisen in order to distinguish the overall process from the individual stage of "appropriate assessment". Throughout this Report we use the term HRA for the overall process and restrict the use of Appropriate Assessment to the specific stage of that name.

1.3. Vale of White Horse District

1.3.1. There is no pre-defined guidance that dictates the physical scope of an HRA of a Local Plan. Therefore, in considering the physical scope of the assessment we were guided primarily by the identified impact pathways rather than by arbitrary

'zones'. The LPP2 is being developed following the adoption of the LPP1, which was also subject to HRA. Therefore the physical scope of the LPP1 HRA provides a foundation for determining the relevant European sites to include in the HRA of the LPP2. Current guidance suggests that the following European sites be included in the scope of assessment:

- All sites within the VoWH District boundary; and
- Other sites shown to be linked to development within the District boundary through a known 'pathway' (discussed below).
- 1.3.2. Briefly defined, pathways are routes by which a change in activity within the Local Plan area can lead to an effect upon a European site. In terms of the second category of European site listed above, CLG guidance states that the HRA should be 'proportionate to the geographical scope of the [plan policy]' and that 'an HRA need not be done in any more detail, or using more resources, than is useful for its purpose' (CLG, 2006, p.6).
- 1.3.3. There are two European sites within the VoWH District Cothill Fen SAC and Hackpen Hill SAC. European sites also lie in adjoining districts and the potential for longer range and indirect effects upon these sites has been considered (Table 1). Figure 1 shows the location of the European sites in relation to the VoWH District.

Table 1 European sites considered at the screening stage of the Habitats Regulations Assessment

Site	Minimum Distance from the Vale of White Horse District
Cothill Fen SAC	Within the district
Hackpen Hill SAC	Within the district
Oxford Meadows SAC	Adjacent to the north east corner of the district; connected by the A34 and A40
Little Wittenham SAC	2.5km east of the district

1.3.4. Other European sites were scoped out of the HRA as it was deemed that no actual pathway existed connecting them to development under the LPP2.

2. Methodology

2.1 Introduction

- 2.1.1. The HRA has been carried out in the continuing absence of formal central Government guidance, although general EC guidance on HRA does exist¹. The former Department of Communities and Local Government (DCLG) released a consultation paper on the Appropriate Assessment of Plans in 2006². As yet, no further formal guidance has emerged. However, Natural England has produced its own internal guidance³ as has the RSPB⁴. Both of these have been referred to alongside the guidance outlined in paragraph 1.2.4 in undertaking this HRA.
- 2.1.2. Figure 2 below outlines the stages of HRA according to current draft DCLG guidance. The stages are essentially iterative, being revisited as necessary in response to more detailed information, recommendations and any relevant changes to the plan until no significant adverse effects remain.

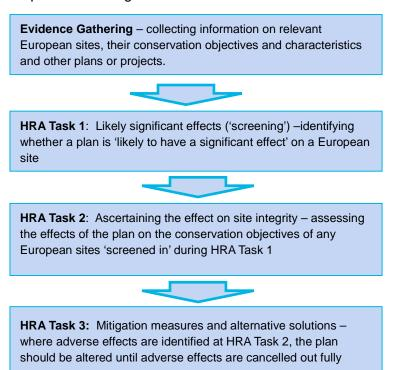


Figure 2 Four Stage Approach to Habitats Regulations Assessment. Source CLG, 2006.

2.1.3. This section describes the process involved in HRA. In practice, HRA of projects can be broken down into four discrete stages, each of which effectively culminates

¹ European Commission (2001): Assessment of plans and projects significantly affecting Natura 2000 Sites: Methodological Guidance on the Provisions of Article 6(3) and 6(4) of the Habitats Directive.

² CLG (2006) Planning for the Protection of European Sites, Consultation Paper

³ http://www.ukmpas.org/pdf/practical_guidance/HRGN1.pdf

⁴ Dodd A.M., Cleary B.E., Dawkins J.S., Byron H.J., Palframan L.J. and Williams G.M. (2007)

The Appropriate Assessment of Spatial Plans in England: a guide to why, when and how to do it. The RSPB, Sandy.

in a test. The stages are sequential, and it is only necessary to progress to the following stage if a test is failed. The stages are:

- Stage 1 Likely Significant Effect Test;
- Stage 2 Appropriate Assessment; and
- Stages 3 and 4 Assessment of Alternative Solutions and Imperative Reasons of Overriding Public Interest Test.

2.2 Stage 1 – The Likely Significant Effects Test

2.2.1. This is essentially a risk assessment, typically utilising existing data, records and specialist knowledge. The process involves identifying the likely impacts of a project upon a European Site, either alone or in combination with other plans and projects, and considering whether the impacts are likely to be significant. The purpose of the test is to decide whether 'full' Appropriate Assessment is required. The essential question is:

"Is the Plan, either alone or in combination with other relevant projects and plans, likely to result in a significant effect upon European sites?"

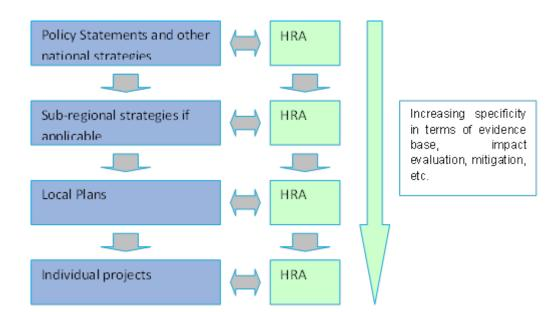
2.2.2. If it can be demonstrated that significant effects are unlikely, no further assessment is required.

2.3 Appropriate Assessment and Mitigation

- 2.3.1. With regard to those European sites where it is considered not possible to 'screen out' the LPP2 without detailed appraisal, it is necessary to progress to the later 'Appropriate Assessment' stage to explore the adverse effects and devise mitigation.
- 2.3.2. The steps involved are detailed in Box 1.

Box 1: The steps involved in Appropriate Assessment

- Explore the reasons for the European designation of these sites.
- Explore the environmental conditions required to maintain the integrity of the selected sites and become familiar with the current trends in these environmental processes.
- 3. Gain a full understanding of the plan and its policies and consider each policy within the context of the environmental processes would the policy lead to an impact on any identified process?
- Decide if the identified impact will lead to an adverse effect on integrity.
- Identify other plans and projects that might affect these sites in combination with the Plan and decide whether there are any adverse effects that might not result from the Plan in isolation but will do so "in combination".
- Develop policy mechanisms to enable the delivery of measures to avoid the effect entirely, or if not possible, to mitigate the impact sufficiently that the effect on the European site is rendered effectively inconsequential.
- 2.3.3. In evaluating significance, AECOM have relied on our professional judgement as well as the results of previous stakeholder consultation regarding development impacts on the European sites considered within this assessment. The level of detail in land use plans concerning developments that will be permitted under the plans will never be sufficient to make a detailed quantification of adverse effects. Therefore, we have again taken a precautionary approach (in the absence of more precise data) assuming as the default position that if an adverse effect cannot be confidently ruled out, avoidance or mitigation measures must be provided. This is in line with the former Department of Communities and Local Government guidance and Court rulings that the level of detail of the assessment, whilst meeting the relevant requirements of the Conservation Regulations, should be 'appropriate' to the level of plan or project that it addresses. This 'tiering' of assessment is summarised in Box 2.



Box 2: Tiering in HRA of Land Use Plans

2.3.4. When discussing 'mitigation' for a Local Plan document, one is concerned primarily with the policy framework to enable the delivery of such mitigation rather than the details of the mitigation measures themselves since the Local Plan document is a high-level policy document. It is important to note that there is a clear mitigation hierarchy with regard to Appropriate Assessment – if possible the plan or project should seek to avoid the impact and if that cannot be achieved, the plan-maker or developer should seek to mitigate the impact to such an extent that an adverse effect on integrity of the European site will not result. Only in exceptional circumstances (following demonstration of 'no alternatives' and 'imperative reasons of over-riding public interest') will compensation be acceptable.

2.4 Confirming Other Plans or Projects that may act In Combination

- 2.4.1. It is a requirement of the Regulations that the impacts of any land use plan being assessed are not considered in isolation but in combination with other plans and projects that may also be affecting the European site(s) in question.
- 2.4.2. In considering the potential for regional housing development on European sites considerations include recreational pressure, reduced air quality and pressure on water resources and quality. The actual geographic impact must also be considered within the context of relevant infrastructure (e.g. road transport corridors and water supply catchments).
- 2.4.3. When undertaking this part of the assessment it is essential to bear in mind the principal intention behind the legislation i.e. to ensure that those projects or plans which in themselves have minor impacts are not simply dismissed on that basis, but are evaluated for any cumulative contribution they may make to an overall significant effect. In practice, in combination assessment is therefore of greatest

relevance when the plan would otherwise be screened out because its individual contribution is inconsequential.

Table 2. Housing to be Delivered Under LDFs of Local Authorities bordering Vale of White Horse

Local Authority	Planning DPD and Timescale	Total housing over the Local Plan Period	Oxfordshire Strategic Housing Market Assessment Recommendations (Net 2011-2031)	Oxford City Unmet Housing Need
South Oxfordshire District	Core Strategy (2018 – 2033) Publication Plan	17,050	17,050 (2011-2033)	3,750
West Oxfordshire District	Submission Local Plan (2011-2031)	15,950	12,700-13,700	2,750
Oxford City*	Core Strategy (2011- 2026)	9,132	24,000-32,000	550
Cherwell	Adopted Local Plan (2011-2031)	22,840	21,800-23,800	4,400
Swindon Borough	Adopted Local Plan (2011-2026)	22,000	NA	NA
Cotswold District	Submission Local Plan (2011-2031)	8,400	NA	NA
Wiltshire (Marlborough Area)	Adopted Local Plan (2006-2026)	920	NA	NA
West Berkshire	Core Strategy (2006- 2026)	10,500	NA	NA

^{*} Oxford City's Preferred Options Local Plan (2016-2036) consultation (June 2017) indicates a likely provision of 8,000 new dwellings. One option does allow for 32,000 new dwellings.

3. Pathways of Impact

3.1 Introduction

3.1.1. In carrying out a HRA it is important to determine the various ways in which land use plans can impact on European sites by following the pathways along which development can be connected with European sites, in some cases many kilometres distant. Briefly defined, pathways are routes by which a change in activity associated with a development can lead to an effect upon a European site.

3.2 Other Relevant Supporting Spatial Studies

- 3.2.1. In determining pathway-receptor potential for impacts of the Plan on European sites, the following data sources have been interrogated:
 - Environment Agency (2012): Kennet and Vale of White Horse Catchment Abstraction Licencing Strategy
 - Environment Agency: Stage 3 and 4 Appropriate Assessments: Review of Consents
 - Thames Water (2014): Final Water Resource Management Plan 2015-2040
 - Thames Water (2015): Five-Year Water Resource Management Plan 2015-2020
 - Oxfordshire Local Transport Plan 2015-2031
 - Locational data available from the Air Pollution Information System (APIS) database

3.3 Recreational Pressure

- 3.3.1. Different types of European sites (e.g. heathland, chalk grassland) are subject to different types of recreational pressures and have different vulnerabilities. Studies across a range of species have shown that the effects from recreation can be complex.
- 3.3.2. There have been several papers published that empirically demonstrate that damage to vegetation in woodlands and other habitats can be caused by vehicles, walkers, horses and cyclists;
 - Wilson & Seney (1994)⁵ examined the degree of track erosion caused by hikers, motorcycles, horses and cyclists from 108 plots along tracks in the Gallatin National Forest, Montana. Although the results proved difficult to interpret, It was concluded that horses and hikers disturbed more sediment on wet tracks, and therefore caused more erosion, than motorcycles and bicycles.

⁵ Wilson, J.P. & J.P. Seney. 1994. Erosional impact of hikers, horses, motorcycles and off road bicycles on mountain trails in Montana. Mountain Research and Development 14:77-88

- Cole et al (1995a, b)⁶ conducted experimental off-track trampling in 18 closed forest, dwarf scrub and meadow & grassland communities (each tramped between 0 - 500 times) over five mountain regions in the US. Vegetation cover was assessed two weeks and one year after trampling, and an inverse relationship with trampling intensity was discovered, although this relationship was weaker after one year than two weeks indicating some recovery of the vegetation. Differences in plant morphological characteristics were found to explain more variation in response between different vegetation types than soil and topographic factors. Low-growing, mat-forming grasses regained their cover best after two weeks and were considered most resistant to trampling, while tall forbs (non-woody vascular plants other than grasses, sedges, rushes and ferns) were considered least resistant. Cover of hemicryptophytes and geophytes (plants with buds below the soil surface) was heavily reduced after two weeks, but had recovered well after one year and as such these were considered most resilient to trampling. Chamaephytes (plants with buds above the soil surface) were least resilient to trampling. It was concluded that these would be the least tolerant of a regular cycle of disturbance.
- Cole (1995c)⁷ conducted a follow-up study (in 4 vegetation types) in which shoe type (trainers or walking boots) and trampler weight were varied. Although immediate damage was greater with walking boots, there was no significant difference after one year.
- Cole & Spildie (1998)⁸ experimentally compared the effects of off-track trampling by hiker and horse (at two intensities - 25 and 150 passes) in two woodland vegetation types (one with an erect forb understorey and one with a low shrub understorey). Horse traffic was found to cause the largest reduction in vegetation cover. The forb-dominated vegetation suffered greatest disturbance, but recovered rapidly. Higher trampling intensities caused more disturbance.
- 3.3.3. Dogs, rather than people, tend to be the cause of many management difficulties, notably by worrying grazing animals, and can cause eutrophication near paths. Nutrient-poor habitats such as heathland are particularly sensitive to the fertilising effect of inputs of phosphates, nitrogen and potassium from dog faeces9.
- Underhill-Day (2005)¹⁰ summarises the results of visitor studies that have 3.3.4. collected data on the use of semi-natural habitat by dogs. In surveys where 100 observations or more were reported, the mean percentage of visitors who were accompanied by dogs was 54.0%.
- 3.3.5. A survey undertaken during October 2011 by Oxford City Council to inform the Oxford Sites and Housing DPD identified that over 80% of visitors to the Oxford Meadows SAC live within 5km of the site. The majority of respondents (82%)

⁶ Cole, D.N. 1995a. Experimental trampling of vegetation. I. Relationship between trampling intensity and vegetation response. Journal of Applied Ecology 32: 203-214

Cole, D.N. 1995b. Experimental trampling of vegetation. II. Predictors of resistance and resilience. Journal of Applied Ecology 32: 215-224

⁷ Cole, D.N. 1995c. Recreational trampling experiments: effects of trampler weight and shoe type. Research Note INT-RN-425. U.S. Forest Service, Intermountain Research Station, Utah.

⁸ Cole, D.N., Spildie, D.R. 1998. Hiker, horse and Ilama trampling effects on native vegetation in Montana, USA. Journal of Environmental Management 53: 61-71
⁹ Shaw, P.J.A., K. Lankey and S.A. Hollingham (1995) – Impacts of trampling and dog fouling on vegetation and soil conditions

on Headley Heath. The London Naturalist, 74, 77-82.

¹⁰ Underhill-Day, J.C. 2005. A literature review of urban effects on lowland heaths and their wildlife. English Nature Research Reports No. 623.

indicated that they were residents of Oxford with only 4% being resident in other parts of Oxfordshire. Those settlements within Vale of White Horse from which visitors originated were Kennington, Botley, North Hinksey and Wytham. However, considerably less than 4% of visitors to the SAC derived from these settlements. The Vale of White Horse LPP2 does not include any site allocation options or areas of search that lie within 5km of Oxford Meadows SAC.

- 3.3.6. It should be emphasised that many European sites are National Nature Reserves (e.g. Cothill Fen) or nature reserves managed by wildlife trusts or nature conservation charities, at which access is encouraged and resources are available to ensure that recreational use is managed appropriately. However, recreational pressure at Cothill Fen could still have a likely significant effect on the integrity of the SAC, dependent on scale and location of options for new development.
- 3.3.7. Where increased recreational use is predicted to cause adverse impacts on a site, avoidance and mitigation should be considered. Avoidance of recreational impacts at European sites involves location of new development away from such sites; Local Development Frameworks (and other strategic plans) provide the mechanism for this. Where avoidance is not possible, mitigation will usually involve a mix of access management, habitat management and provision of alternative recreational space:
 - Access management restricting access to some or all of a European site - is not usually within the remit of the Council and restriction of access may contravene a range of Government policies on access to open space, and Government objectives for increasing exercise, improving health etc. However, active management of access is possible, for example as practised on nature reserves.
 - Habitat management is not within the direct remit of the Council. However the Council can help to set a framework for improved habitat management by promoting cross-authority collaboration and S106 funding of habitat management. In the case of Vale of White Horse, opportunities for this are limited since, according to Natural England, the Cothill Fen component SSSI units are in favourable or unfavourable recovering conditions.
 - Provision of alternative recreational space can help to attract recreational
 users away from sensitive European sites, and reduce additional
 pressure on them. Some species for which European sites have been
 designated are particularly sensitive to dogs, and many dog walkers may
 be happy to be diverted to other, less sensitive, sites. However the
 location and type of alternative space must be attractive for users to be
 effective. The timely delivery of this suitable habitat in advance of
 occupation of dwellings is also required.

3.4 Atmospheric pollution

3.4.1. Current levels of understanding of air quality effects on semi-natural habitats are not adequate to allow a rigorous assessment of the likelihood of significant effects on the integrity of key European sites.

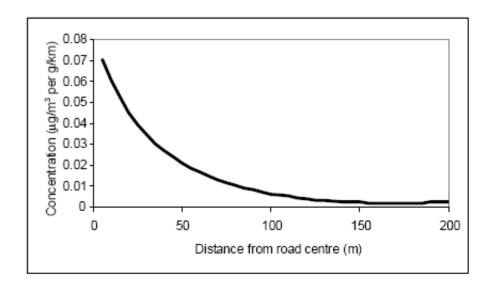
Table 3. Main sources and effects of air pollutants on habitats and species

Pollutant	Source	Effects on habitats and species
Acid deposition	SO2, NOx and ammonia all contribute to acid deposition. Although future trends in S emissions and subsequent deposition to terrestrial and aquatic ecosystems will continue to decline, it is likely that increased N emissions may cancel out any gains produced by reduced S levels.	Can affect habitats and species through both wet (acid rain) and dry deposition. Some sites will be more at risk than others depending on soil type, bed rock geology, weathering rate and buffering capacity.
Ammonia (NH3)	Ammonia is released following decomposition and volatilisation of animal wastes. It is a naturally occurring trace gas, but levels have increased considerably with expansion in numbers of agricultural livestock. Ammonia reacts with acid pollutants such as the products of SO2 and NOX emissions to produce fine ammonium (NH4+)- containing aerosol which may be transferred much longer distances (can therefore be a significant trans-boundary issue.)	Adverse effects are as a result of nitrogen deposition leading to eutrophication. As emissions mostly occur at ground level in the rural environment and NH3 is rapidly deposited, some of the most acute problems of NH3 deposition are for small relict nature reserves located in intensive agricultural landscapes.
Nitrogen oxides NOx	Nitrogen oxides are mostly produced in combustion processes. About one quarter of the UK's emissions are from power stations, one-half from motor vehicles, and the rest from other industrial and domestic combustion processes.	Deposition of nitrogen compounds (nitrates (NO3), nitrogen dioxide (NO2) and nitric acid (HNO3)) can lead to both soil and freshwater acidification. In addition, NOx can cause eutrophication of soils and water. This alters the species composition of plant communities and can eliminate sensitive species.
Nitrogen (N) deposition	The pollutants that contribute to nitrogen deposition derive mainly from NOX and NH3 emissions. These pollutants cause acidification (see also acid deposition) as well as eutrophication.	Species-rich plant communities with relatively high proportions of slow-growing perennial species and bryophytes are most at risk from N eutrophication, due to its promotion of competitive and invasive species which can respond readily to elevated levels of N. N deposition can also increase the risk of damage from abiotic factors, e.g. drought and frost.
Ozone (O3)	A secondary pollutant generated by photochemical reactions from NOx and volatile organic compounds (VOCs). These are mainly released by the combustion of fossil fuels. The increase in combustion of fossil fuels in the UK has led to a large increase in background ozone concentration, leading to an increased number of days when levels across the region are above 40ppb. Reducing ozone pollution is believed to require action at international level to reduce levels of the precursors that form ozone.	Concentrations of O3 above 40 ppb can be toxic to humans and wildlife, and can affect buildings. Increased ozone concentrations may lead to a reduction in growth of agricultural crops, decreased forest production and altered species composition in semi-natural plant communities.
Sulphur Dioxide SO2	Main sources of SO2 emissions are electricity generation, industry and domestic fuel combustion. May also arise from shipping and increased atmospheric concentrations in busy ports. Total SO2 emissions have decreased substantially in the UK since the 1980s.	Wet and dry deposition of SO2 acidifies soils and freshwater, and alters the species composition of plant and associated animal communities. The significance of impacts depends on levels of deposition and the buffering capacity of soils.

- 3.4.2. The main pollutants of concern for European sites are oxides of nitrogen (NO_x), ammonia (NH_3) and sulphur dioxide (SO_2). NO_x can have a directly toxic effect upon vegetation. In addition, greater NO_x or ammonia concentrations within the atmosphere will lead to greater rates of nitrogen deposition to soils. An increase in the deposition of nitrogen from the atmosphere to soils is generally regarded to lead to an increase in soil fertility, which can have a serious deleterious effect on the quality of semi-natural, nitrogen-limited terrestrial habitats.
- 3.4.3. Sulphur dioxide emissions are overwhelmingly influenced by the output of power stations and industrial processes that require the combustion of coal and oil. Ammonia emissions are dominated by agriculture, with some chemical processes also making notable contributions. As such, it is unlikely that material increases in SO2 or NH₃ emissions will be associated with Local Development Frameworks. NO_x emissions, however, are dominated by the output of vehicle exhausts (more than half of all emissions). Within a 'typical' housing development, by far the largest contribution to NO_x (92%) will be made by the associated road traffic. Other sources, although relevant, are of minor importance (8%) in comparison¹¹. Emissions of NO_x could therefore be reasonably expected to increase as a result of greater vehicle use as an indirect effect of the LDF.
- 3.4.4. According to the World Health Organisation, the critical NO_x concentration (critical threshold) for the protection of vegetation is 30 µgm⁻³; the threshold for sulphur dioxide is 20 µgm⁻³. In addition, ecological studies have determined 'critical loads' of atmospheric nitrogen deposition (that is, NO_x combined with ammonia NH₃) for key habitats within European sites.

Local Air Pollution

3.4.5. According to the Department of Transport's Transport Analysis Guidance, "Beyond 200m, the contribution of vehicle emissions from the roadside to local pollution levels is not significant"¹³.



Proportions calculated based upon data presented in Dore CJ et al. 2005. UK Emissions of Air Pollutants 1970
 2003. UK National Atmospheric Emissions Inventory. http://www.airquality.co.uk/archive/index.php

¹² The critical load is the rate of deposition beyond which research indicates that adverse effects can reasonably be expected to occur

¹³ www.webtag.org.uk/archive/feb04/pdf/feb04-333.pdf

Figure 3. Traffic contribution to concentrations of pollutants at different distances from road (Source: DfT)

3.4.6. This is therefore the distance that has been used throughout this HRA in order to determine whether European sites are likely to be significantly affected by development under the Local Plan Part 2. Given that sites detailed in Table 4 lie within 200m of roads that may be regularly used by vehicle journeys arising from VoWH as a result of the increased population, it was concluded that air quality should be included within the scope of this assessment. The location of these roads in relation to the European sites is shown in Figure 1.

Table 4. Critical nitrogen loads, actual rates of nitrogen deposition and NOx concentrations¹⁴ for the four European sites considered within this assessment (APIS data correct as of 30/08/17) Note that data presented in this table are based on centroids of the European site; deposition rates and concentrations in different parts of each European site may vary

Site	Grid reference ¹⁵	Key features	Minimum ¹⁶ critical loads (Kg N/ha/yr)	Actual mean nitrogen deposition ¹⁷	Actual mean NOx concentration (µgm ⁻³)	Actual mean SO ₂ concentration (µgm ⁻³)
Cothill Fen SAC	SU463999	Fen, marsh and swamp	15	17.2	14.5	0.3
Hackpen Hill SAC	SU352847	Calcareous grassland	15	19.3	9.9	0.2
Little Wittenham SAC	SU572929	Great-crested newts	10	18.8	15.3	0.3
Oxford Meadows SAC	SP484099	Neutral grassland	20	15.2	24.9	0.4

3.5 Water abstraction

- 3.5.1. The South East is generally an area of high water stress.
- 3.5.2. The majority of the Vale of White Horse district is supplied via the 'Kennet and Vale of the White Horse' catchment¹⁸, with a combination of surface and groundwater supply, with most from groundwater and for public water supply, the remainder for farming, domestic, recreation, industry and the environment. The southern boundary of the Vale of White Horse CAMS area is dominated by a Chalk and Upper Greensand outcrop. A groundwater divide follows the topography of the catchment, with groundwater in the scarp slope flowing into the Vale of White Horse catchment, and the remainder flowing into the Kennet catchment. This groundwater flow feeds the headwaters of the surface watercourses within the CAMS area. In the rest of the catchment, clays underlie the area so the rivers are typically flashy in nature (respond quickly to rainfall events).

¹⁴ As NO₂

¹⁵ For sites outside Vale of White Horse District, grid references relate to the closest points to the District.

¹⁶ APIS provides a critical load range – on a precautionary basis, this assessment uses the lowest figure in that range

¹⁷ To a resolution of 5 km

¹⁸ Environment Agency. 2012. The Kennet and Vale of White Horse Catchment Abstraction Licencing Strategy

- 3.5.3. The catchment areas underlying the VoWH are regarded as having water available for abstraction. All new consumptive surface water and groundwater licences (only those that are in direct hydraulic continuity with a nearby river) will be subject to a dual hands off flow (HOF) system (a local HOF and a Q50 HOF set at Kingston on the River Thames) to protect flows in the Lower Thames. Abstraction in the Vale draws upon water resources from the wider River Thames catchment, and the Lower Thames is classified as 'over-abstracted.' Any consumptive abstraction from the tributaries will reduce flows in the Thames, causing the Lower Thames to become further 'over abstracted.' Flows in the Lower Thames need to be maintained for the environment, navigation, recreation and to protect existing licences, including abstractions for public water supply. The Vale of White Horse CAMS rivers are all tributaries of the River Thames.
- 3.5.4. According to the final Thames Water Resources Management Plan (2014), the Vale of White Horse is covered by Thames Water's Swindon, North and South Oxfordshire (SWOX) Water Resources Zone (WRZ). This WRZ is calculated to suffer an increasing deficit under peak demand, rising to -33 Ml/d by 2039/40. Whilst Thames Water Utilities Ltd intends to increase its metering programmes into the zone in order to conserve resources, it already has low levels of leakage.

3.6 Water quality

- 3.6.1. Increased amounts of housing or business development can lead to reduced water quality of rivers and estuarine environments. Sewage and industrial effluent discharges can contribute to increased nutrients on European sites leading to unfavourable conditions. In addition, diffuse pollution, partly from urban run-off has been identified during an Environment Agency Review of Consents process, as being a major factor in causing unfavourable condition of European sites.
- 3.6.2. Overall, water quality in England is improving, but there is still a considerable disparity between the various regions.
- 3.6.3. The quality of the water that feeds European sites is an important determinant of the nature of their habitats and the species they support. Poor water quality can have a range of environmental impacts:
 - At high levels, toxic chemicals and metals can result in immediate death
 of aquatic life, and can have detrimental effects even at lower levels,
 including increased vulnerability to disease and changes in wildlife
 behaviour.
 - Eutrophication, the enrichment of plant nutrients in water, increases plant
 growth and consequently results in oxygen depletion. Algal blooms,
 which commonly result from eutrophication, increase turbidity and
 decrease light penetration. The decomposition of organic wastes that
 often accompanies eutrophication deoxygenates water further,
 augmenting the oxygen depleting effects of eutrophication. In the marine
 environment, nitrogen is the limiting plant nutrient and so eutrophication
 is associated with discharges containing available nitrogen.
- 3.6.4. Some pesticides, industrial chemicals, and components of sewage effluent are suspected to interfere with the functioning of the endocrine system, possibly having negative effects on the reproduction and development of aquatic life.

- 3.6.5. The watercourses in the Vale of White Horse catchment have been monitored by the Environment Agency¹⁹ (and river quality data is consequently available): the area is assessed as mostly having poor or moderate biological quality with objectives to be either moderate or good by 2027.
- 3.6.6. A consequence of increased development within the Vale will be increased volume of waste water and sewage. For treatment works close to capacity, further development may increase the risk of effluent escape into aquatic environments. In many urban areas, sewage treatment and surface water drainage systems are combined, and therefore a predicted increase in flood and storm events could increase pollution risk.
- 3.6.7. Waste water within the district is dealt with by Thames Water Utilities Ltd.
- 3.6.8. In addition to water quality from treated effluent discharge, surface water quality can also be affected through runoff on hard standing or tarmac which can affect European sites if it occurs within the catchment of that European site.

¹⁹ http://maps.environment-agency.gov.uk/wiyby/wiybyController?ep=maptopics&lang=_e

4. Screening of Local Plan 2031 Part 2 Policies

4.1 Introduction

- 4.1.1. The following table (Table 5) highlights the proposed Local Plan policies including revisions. Where there is a conclusion of no likely significant effect on European sites, the final column is shaded green. Where this conclusion cannot be made, the shading is orange to indicate that more detailed screening is required. That more detailed screening is presented in later chapters.
- 4.1.2. All remaining policies were assessed to not require screening for likely significant effects on European sites within the Vale of White Horse District.

Table 5. HRA Screening of Local Plan Policies

Policy reference	Policy	Preliminary HRA Screening outcome
Core Policy 4a – Meeting Our Housing Needs	The strategy for meeting the housing target for the Vale of White Horse is set out within Core Policy 4: Meeting our Housing Needs (Local Plan 2031: Part 1) and includes details of the strategic allocations necessary to meet this target, along with a policy framework for development.	The quantum and location of housing development to be delivered under the LPP2 is set out within these policies.
Core Policy 8a – Additional Site Allocations for Abingdon- on-Thames and Oxford Fringe Sub-Area	This policy sets out how the Council will address housing needs arising from elsewhere in the Housing Market Area, expressly the quantum of unmet housing need for Oxford City to be addressed within the Vale of White Horse of 2,200 homes, as agreed by the Oxford Growth Board in September 2016.	Housing development can lead to likely significant effects on European sites through impact pathways including recreational pressure, water resource demands, water quality effects and reduced air quality.
Core Policy 15a – Additional Site Allocations for South East Vale Sub-Area	The housing target for the Vale of White Horse is for at least 22,760 homes to be delivered in the plan period between 2011 and 2031. 12,495 dwellings will be delivered through strategic allocations. 3,420 dwellings will be delivered through additional allocations. The agreed quantum of unmet housing need for Oxford City to be addressed within the Vale of White Horse of 2,200 dwellings will be provided for through either strategic or additional sites provided for within the Abingdon-on-Thames and Oxford Fringe Sub-Area. The additional site allocations also complement those set out within the Part 1 plan to assist with delivering the Spatial Strategy and supporting infrastructure delivery. Additional dwellings (for example, windfalls) will be delivered through Neighbourhood	Regardless of the location and scale of new housing development all new development within VoWH is considered to lead to potential for reduced air quality effects on Oxford Meadows SAC, an issue that is being considered strategically across Oxfordshire, and which was appraised during the HRA of the LPP1. The issue is discussed in further detail in Chapter 8 of this HRA report. Although there is the potential for 1,290 homes to

Policy reference

Policy

Development Plans or through the Development Management Process. The contribution of all sources of housing supply are shown by the following table which supersedes the table set out in Core Policy 4:

Category	Number of Dwellings	
Housing requirement for the	e full plan period (Apr 2011 to Mar 2031)	22,760
Housing Completions (Apr	4,672	
Housing Supply	Known Commitments	3,061
(Apr 2016 to Mar 2031)	Local Plan 2031 Part 1 allocations	12,495
	Local Plan 2031 Part 2 allocations	3,420
	Windfalls	1,100

Additional Allocations

In addition to the strategic site allocations set out in **Core Policy 4**, development will be supported at the additional site allocations through a masterplanning process involving the community, local planning authority, developer and other stakeholders, where development meets the requirements set out within the Development Site Templates shown by **Appendix A** and are in accordance with the Development Plan taken as a whole. The following tables show how the level of housing required through additional sites will be distributed:

Abingdon-on-Thames and Oxford Fringe Sub-Area

Settlement / Parish	Settlement Type	Site Name	Number of Dwellings
East Hanney	Larger Village	North West East Hanney	80
East Hanney		East of East Hanney	50
Kingston Bagpuize with Southmoor (Parish of Fyfield and Tubney)		East Kingston Bagpuize with Southmoor	600
Marcham		South East Marcham	90
Shippon	Smaller Village	Dalton Barracks	1,200 ^{b, c}

Preliminary HRA Screening outcome

be delivered within 2km of Cothill Fen SAC by 2031, the location of the housing in relation to the existing road network means that the majority of any journeys arising are unlikely to take motorists within 200m of the SAC (as the more major routes lie further away from the SAC). However, it is recommended that an air quality assessment would be required in order to demonstrate no likely significant effects on Cothill SAC from reduced air quality arising from development at Dalton Barracks.

Of the housing sites which are listed above the following are screened in for further assessment in Chapters 5-8 as an increase in housing development has potential to lead to other effects on European sites, in particular, recreational pressure on Cothill Fen SAC;

 Dalton Barracks (Shippon) – lies 1km from Cothill Fen SAC and is screened in for further assessment of potential for likely significant effects to arise through recreational pressure.

South East of Marcham lies within 2km of Cothill Fen SAC and is screened in for further assessment of potential likely significant effects to arise through recreational pressure.

According to data relating to the known hydrological pathways supplying Cothill Fen SAC, both Dalton Barracks and South East Marcham lie outside the hydrological catchment of the SAC.

Policy reference	Policy			Preliminary HRA Screening outcome	
	Total			2,020	
	South East Vale Sub-	Area			
	Settlement / Parish	Settlement Type	Site Name	Number of Dwellings	
	Grove	Local Service Centre	North West Grove	400 d	
	Harwell Campus	Larger Village e	Harwell Campus	1,000	
	Total			1,400	
	Total			1,400	
	b The allocation at Dalton Barracks has the capacity to deliver considerably more housing, subject to appropriate infrastructure improvements. Housing which is in addition to the 1,20 homes is expected to be delivered after 2031. c The allocation at North West Grove has the capacity to deliver considerably more housing subject to appropriate infrastructure improvements. Housing which is in addition to the 400 homes is expected to be delivered after 2031. d Harwell Campus has services and facilities equivalent to a Larger Village.			erably more housing, addition to the 400 age.	
Core Policy 8b – Dalton Barracks Comprehensive Development Framework	prehensive			Dalton Barracks lies in close proximity (1km) to Cothill Fen SAC. The SAC is vulnerable to effects of recreational pressure that could arise from new development at this location alone, and also when considered in combination with development elsewhere within the Vale. However, the policy does state that:	
	The site is removed from the Oxford Green Belt in accordance with Core Policy 13a . The site area, however, contains a large area of land that will remain within the Oxford Green Belt and any development on this area will be limited to Green Belt-compatible development. This area will include a substantial Country Park, located on the western side of the site that should be planned for as part of the comprehensive development framework. Proposals for development at Dalton Barracks must demonstrate how they contribute			 The Council will continue to work withNatural England and other relevant stakeholders to prepare a comprehensive development framework for the site; the development is in accordance with and makes the necessary contributions to a comprehensive 	

Policy reference	Policy	Preliminary HRA Screening outcome
	towards a comprehensive approach to development. The Council will continue to work with the Defence Infrastructure Organisation, Oxfordshire County Council, Natural England and other relevant stakeholders to prepare a comprehensive development framework for the site. Additional guidance will be provided by a comprehensive development framework that will be published as a Supplementary Planning Document and will ensure proposals are considered in the context of a comprehensive approach to the whole site, including:	 landscape plan for the whole site, including the provision of a Country Park of at least 80 hectares; and in considering proposals for new development and redevelopment it should be demonstrated that there would be no adverse impact on Cothill Fen SAC and protection for the SSSI located to the west of the site.
	 i. the development is in accordance with and meets the requirements of a travel plan for the whole site to make the necessary contributions in order to implement sustainable transport initiatives, including minimising car usage and increasing the use of public transport, walking and cycling 	The policy clearly indicates that any development at this location will need to be subject to project-level HRA.
	ii. the development is in accordance with and makes the necessary contributions to a comprehensive landscape plan for the whole site, including the provision of a Country Park of at least 80 hectares	
	iii. in considering proposals for new development and redevelopment it should be demonstrated that there would be no adverse impact on Cothill Fen SAC and protection for the SSSI located to the west of the site, and	
	iV. proposals for buildings and structures (including their extensions) will not unacceptably harm the character and appearance of the surrounding area, taking into account their location, scale, bulk and height.	
Core Policy 16b – Didcot Garden Town	Proposals for development within the Didcot Garden Town Masterplan Area, as defined on the Adopted Policies Map will be expected to demonstrate how they positively contribute to the achievement of the Didcot Garden Town Masterplan Principles	At present, details on the Didcot Garden Town proposals remain to be developed and this policy merely sets out Principles associated with any future development.
		This location, coupled with other development within the Vale and in the wider area has the potential to lead to increased pressure on Oxford Meadows SAC through reduced air quality resulting from increased traffic utilizing the A34.
		However, it is noted that further details will be included in a future DPD and SPD relating specifically to this

Policy reference	Policy	Preliminary HRA Screening outcome development, and at this point it will be appropriate to
		consider the implications of this in combination with
	Proposals for major development will need to be supported by a Transport Assessment or	other plans and projects.
Development Policy 16 – Transport Assessments and Travel Plans	Statement and Travel Plan in accordance with Oxfordshire County Council guidance, including their Walking and Cycling Design Guide, and the latest National Planning Practice Guidance. The scope of the assessment should be agreed with the County Council as the highway authority, in association with the district council, as the planning authority. Highways England should also be consulted as appropriate, in accordance with Highways England guidance. The Transport Assessment and Travel Plan will need to demonstrate consistency with Core Policy 37: Design and Local Distinctiveness in addition to the sustainable transport priorities identified in Local Plan Part 1 and other relevant Local Plan policies.	This plan promotes sustainable transport and therefore will not lead to a likely significant effect on European sites. There is the potential for the policy to assist in leading to a reduction in air quality on European sites by promoting increased sustainable transport within the district
Development Policy 30 – Protection of Public Rights of Way, National Trails and Open Access Areas	Development on and/or over public rights of way will be permitted where the development can be designed to accommodate satisfactorily the existing route or where the right of way is incorporated into the development site as an attractive, safe and continuous route. Alternative routes will need to be made equally or more attractive, safe and convenient to rights of way users.	This policy reflects the council's position on maintaining and protecting public rights of way and seeing to improve access to existing rights of way and National Trails.
	The Council will actively seek opportunities to improve the accessibility and the addition of new connections and status upgrades to the existing rights of way network, including National Trails. Proposals of this nature will be supported where they would not lead to increased pressure on sensitive sites, such as those of important ecological value.	Increasing access to existing public rights of way and creating new connectors to existing public rights of way may lead to localized increases in recreational activity, which has the potential to increase recreational pressure on European sites such as Cothill Fen SAC.
	Development will not be permitted where proposals remove, narrow or materially impair the approved line of the Thames Path or Ridgeway National Trails, key connecting routes and/or public access to them.	However, the policy does state that proposals of this nature will be supported where they would not lead to increased pressure on sensitive sites, such as those of important ecological value.
Development Policy 32 – Open Space	 a. Proposals for major* residential developments will be required to provide or contribute towards safe, attractive and convenient open space in accordance with the open space standards as set out in Appendix F including: 	This plan promotes the inclusion of public open green space and outdoor leisure facilities with new housing developments.

Policy reference	Policy	Broliminary HPA Screening outcome
Folicy reference	children's Play and youth Provision public Open Space allotments. b. Development of open space will only be permitted provided that:	Preliminary HRA Screening outcome With the provision of public open green space and outdoor leisure facilities there is potential to reduce recreational pressure on European sites within and outside the district and therefore have a positive impact on the favourable conservation status of European sites.
	 when assessed against the Open Spaces Report, it is clearly shown that the Open Space is surplus to requirements; or the loss resulting from the proposed development would be replaced by equivalent or better provision in terms of scale, quantity and quality in a suitable and accessible location; or the development is for alternative sports and recreational provision, the needs for which clearly outweigh the loss; or the proposed development is ancillary to the main use of the site and strengthens its public open space function. 	
Development Policy 33 – Leisure and Sports Facilities	 a. New housing developments will be required to provide or contribute towards indoor and outdoor leisure and sports facilities in accordance with the local standards as set out in Appendix F. On sites of major development* financial contributions towards providing or improving off-site provision will be required. b. Development of existing leisure and sports facilities will not be permitted unless it can be demonstrated that: 	This plan promotes the creation of leisure facilities. This is unlikely to have a significant effect on European sites in terms of recreational pressure. With the provision of leisure facilities there is the potential to reduce recreational pressure on European sites within the district and therefore have a positive impact on the favourable status of European sites.
	 i. when assessed against the Leisure Facilities Study, Local Leisure Facilities Study and / or Playing Pitch Study, it is clearly shown that the leisure and / sport facility is surplus to requirements; or ii. the loss resulting from the proposed development would be replaced by equivalent or better provision in terms of scale, quantity and quality in a suitable and accessible location; or 	

Policy reference	Policy	Preliminary HRA Screening outcome
	iii. the development is for alternative sports and recreational provision, the needs for which clearly outweigh the loss; or iv. the proposed development is ancillary to the main use of the site and strengthens its function. * As defined by Development Management Procedure Order 2010.	
Development Policy 34 - New Countryside Recreation Facilities	Development proposals for small scale countryside recreational facilities will be supported, provided that:	This plan promotes the creation of commercial leisure facilities and countryside recreational facilities. This is
	i. it does not harm the North Wessex Downs Area of Outstanding Natural Beauty and/or its setting	unlikely to have a significant effect on European sites in terms of recreational pressure. With the provision of commercial and countryside leisure facilities there is the
	ii. it is consistent with Core Policy 13: Green Belt	potential to reduce recreational pressure on European sites within the district and therefore have a positive
	iii. it does not adversely impact on heritage assets	impact on the favourable status of European sites.
	iv. it is located within good access to public transport and will not impact on the existing Public Rights of Way Network	In theory new development within catchment areas of water sensitive European sites could give rise to changes in surface and groundwater flows and
	v. it respects the settlement character, locality and intrinsic beauty	increased pollution through run off but the policy does include the provision that they will not be permitted
	vi. it does not harm the ecology of the area.	unless they do not have a detrimental effect upon the landscape or ecology of the area. Therefore new
		countryside recreational facilities are unlikely to have a significant effect on European sites.

5. Cothill Fen SAC

5.1 Introduction

5.1.1. Cothill Fen supports outstanding examples of nationally rare calcareous fen and moss-rich mire communities together with associated wetland habitats. It is one of a number of nationally important sites where the vegetation of the area over the past ten millennia can be interpreted from peat samples. Cothill Fen exhibits succession from open water to fen, scrub and carr, together with an adjacent area of ancient woodland. Plant distribution varies in conjunction with differences in water table, canopy cover, peat depth, soils and historical factors such as peat cutting and attempts at drainage. Over 330 vascular plants have been recorded, including species which are uncommon in southern England, together with many uncommon invertebrates. The site is located approximately 2km to the north west of Shippon on the edge of Abingdon-on-Thames.

5.2 Features of European Interest²⁰

- 5.2.1. The site is designated as a SAC for its:
 - Calcium-rich, spring-water-fed fens; and
 - Alder woodland on floodplains

5.3 Conservation objectives

- 5.3.1. The Conservation Objectives for the European interests on the SSSI are, subject to natural changes:
 - To maintain²¹, in favourable condition, the habitats of European importance.
- 5.3.2. During the most recent Conditions Assessment process (May, 2009), 65% of the site was in favourable condition with the remainder recovering from unfavourable status. This latter specifically related to the Parsonage Moor component which was previously unfavourable due to lack of management and low water levels.
- 5.3.3. From examination of the UK Air Pollution System (www.apis.ac.uk) it can be seen (Table 6) that the SAC is currently suffering from poor air quality. Cothill Fen SAC currently exceeds the minimum critical load for nitrogen deposition.
- 5.3.4. The Site Improvement Plan for Cothill Fen²² indicates the following threats that, at the least, are identified as requiring investigation:
 - Hydrological changes;
 - Water pollution; and
 - Air pollution.

²⁰ Features of European Interest are the features for which a European site is selected. They include habitats listed on Annex 1 of the Habitats Directive, species listed on Annex II of the EC Habitats Directive and populations of bird species for which a site is designated under the EC Birds Directive.

²¹ Maintenance implies restoration if the feature is not currently in favourable condition.

²² http://publications.naturalengland.org.uk/publication/6482436405854208?category=4981459005734912

5.4 Key environmental conditions

- 5.4.1. The key environmental conditions that support the features of European interest are:
 - High water table;
 - Good water quality;
 - Appropriate grazing regime; and
 - Calcareous, base-rich water supply.

5.5 Potential effects of the plan

- 5.5.1. Two potential effects of the Local Plan 2031 Part 2 document upon the SAC have been identified;
 - Air Quality
 - Recreational Pressure
- 5.5.2. Consultation with Natural England has raised queries regarding potential for effects of the LPP2 on the SAC through hydrological pressures. These are discussed below.
- 5.5.3. Cothill Fen SAC is one of the few European sites for which a digital hydrological catchment is known²³ (see Figure 4 below).

I've attached a link which should download the report in question from our records management system - Eco-hydrological assessment of the risks to the long-term integrity of Cothill Fen SAC, Oxon. The hydrological catchment diagram in question can be found on page 22 of the report.

Having looked at both of the catchments the original one which was used as part of the LPP1 covers a slightly larger area (mainly to the north and east) so in being precautionary we would prefer that this were used with regard to assessing the potential impacts of LPP2 allocations."

²³ This was sourced in 2014 from Natural England's Nature on the Map portal, which no longer exists. Consultation with Natural England has determined that this catchment area is considered to remain valid.

Piotr Behnke (31/08/17) – "I've now been able to catch up with my colleague who is responsible for the SSSI at Cothill Fen SAC and have been informed of a report from 2016 entitled "Eco-hydrological assessment of the risks to the long-term integrity of Cothill Fen SAC, Oxon". This includes a diagram which shows an extent for the hydrological catchment however this appears to effectively be based upon the 1978 work carried out by Peter Morris and we aren't aware of any more up to date catchment work at this time (unless the SFRA is currently doing this). Unfortunately we don't have a GIS file for this catchment.

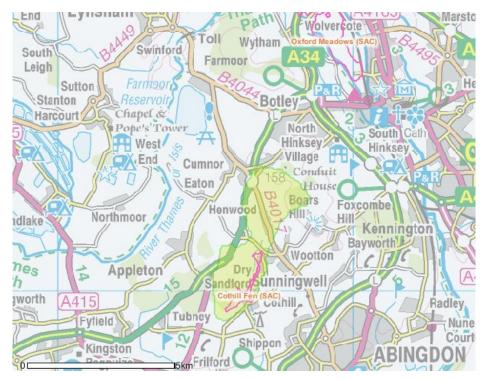


Figure 4 Approximate hydrological catchment for Cothill Fen SAC

- 5.5.4. Development proposals within the zone highlighted in Figure 4 should undertake project-level HRA that will need to demonstrate that no interference with groundwater flows to the SAC would be created by the footprint of the development and that no localised run-off or pollution sources would occur that would lead to reduction of water quality in the SAC. The LPP2 does not however make any site allocations within this zone.
- 5.5.5. The site allocation closest to the SAC and the known hydrological catchment is Dalton Barracks. Studies undertaken specifically to inform planning for development on Dalton Barracks have demonstrated that it is very unlikely that surface or shallow sub-surface flows from the development footprint would occur into the catchment of the SAC and nearby SSSIs within the same catchment²⁴. Surface water flows from the proposed development were modelled and it was found that "the majority of surface flow would drain towards the Wildmoor Brook in an easterly to southerly direction." No flows were found to occur in the direction of the SAC. It was also determined that it is very unlikely for groundwater from the development site to interact with the Cothill Fen designated areas. The report states that "it can still be determined that it is very unlikely for groundwater from the development site to interact with the Dry Sandford Pit or Cothill Fen designated areas. This is due to the fact that these designated areas at a higher elevation than the majority of the development site and due to the lateral distance between these designated areas and the development area."
- 5.5.6. Therefore effects of the LPP2 on the SAC through water quality and hydrological effects can be screened out.

Air Quality

5.5.7. The site allocation at Dalton Barracks (proposed to accommodate 1,200 dwellings to 2031, with the potential for more thereafter), coupled with the

²⁴ Dalton Barracks SSSI Hydrological Assessment (January 2017) . Carter Jonas.

allocation at South East of Marcham (90) is likely to lead to increased vehicular movements in the local area. However, the main routes for vehicular traffic will not be the country lanes around Cothill Fen but the major roads (e.g. A34) to the east that provide commuter links.

5.5.8. There is an expectation that significant increases in vehicular movements within 200m of Cothill Fen SAC are unlikely, and it is therefore considered unlikely that any air quality impact on Cothill Fen will arise. However, it has been confirmed that project-level transport data will be generated and incorporated into wider growth models that will allow a conclusion as to whether increases in AADT will necessitate air quality calculationsto assess the potential for likely significant effects on Cothill Fen as a result of Dalton Barracks development, both alone and in combination with other plans and projects. It is anticipated that this data will be available and subject to analysis prior to the LPP2 being subject to Examination in Public. Natural England has confirmed that they are accepting of this approach..

Other Plans and Projects

5.5.9. Natural England has requested consideration of in combination effects on air quality at Cothill Fen SAC, specifically from the site allocation at Dalton Barracks alongside Park & Ride (P&R) schemes at Cumnor and Lodge Hill. Whilst Core Policy 12a of the LPP2 seeks to safeguard land for such purposes (i.e. preventing it from being subject to conflicting development use), the P&R schemes themselves are not committed to in the LPP2, or in LPP1. Lodge Hill is on the western side of the A34, approximately 3.5km from Cothill Fen, and would be likely to serve as a major public transport link between Dalton Barracks and employment sites to the east of Oxford. - Cumnor is closer to the SAC, lying 2.2km north of the SAC and accessible via Wootton which lies adjacent to the SAC. For any future plans for the P&R, it would be useful to undertake transport modelling studies of the effect on Cothill Fen SAC. It would be expected that the county council's Local Transport Plan, which is subject to its own HRA, would include this assessment. The same considerations would apply to safeguarding of land for a bypass south of Marcham, as outlined in Core Policy 12a. Ultimately, the project-specific HRA for Dalton Barracks (where transport and air quality modelling is recommended), would need to take schemes such as relevant P&Rs and road schemes into consideration.

Recreational Pressure and Urbanisation

- 5.5.10. The LPP1 allocates 20,560 new dwellings to be delivered over the lifetime of the Local Plan (to 2031), with 12,495 to be delivered through strategic allocations and a further 1,000 to be determined, potentially through the LPP2. The LPP2 allocates seven sites to deliver the remaining needs for the district and also to meet the agreed 2,200 dwellings apportionment of un-met housing need for Oxford City.
- 5.5.11. In undertaking the HRA of the LPP1, strategic housing locations were assessed for potential likely significant effects on Cothill Fen SAC, with a conclusion that none, either alone or 'in combination' was likely to lead to significant adverse effects.
- 5.5.12. At present, up to 1,290 houses to be delivered via the LPP2 could lie within 2km of Cothill Fen SAC.
- 5.5.13. Cothill Fen comprises terrain that on the whole is of an inaccessible nature away from designated paths. A site visit indicated that at Parsonage Moor the habitat is extremely wet off-path, whilst footpaths through other parts of the SAC are lined by dense growth of reedbeds. The SAC is part designated for its 'alder

- woodland on floodplains' and theoretically in places visitors and dogs could stray from the designated paths into this habitat.
- 5.5.14. However, access overall is limited by a minimal number of off-road parking spaces (approximately 10-15 at Cothill, close to Parsonage Moor and only 3-4 at Lashford Lane), though parking on residential streets and other public areas is possible. The majority of access is however likely to be through walking or cycling. Where footpaths exist at Parsonage Moor and Lashford Lane, off-path access is restricted in places by fencing, whilst Parsonage Moor has signs and gates/stiles restricting access for dog walkers. Parsonage Moor also lacks a circular walk, with only a small section of board walk over marshy ground which again limits the number of people likely to enter the Fen.
- 5.5.15. Part of the SAC is a National Nature Reserve so access is managed. Natural England and the Oxford Conservation Volunteers undertake footpath management/improvement specifically to ensure that people are discouraged from travelling 'off-track'.
- 5.5.16. Moreover, under-grazing and a lack of trampling appear to have historically been more of a problem at this site than excessive trampling. Recreational pressure is not recognised as a threat to the site under its Site Improvement Plan.
- 5.5.17. In addition to the National Nature Reserve, parts of the SAC are also Berkshire, Buckinghamshire & Oxfordshire Wildlife Trust (BBOWT) reserves (Parsonage Moor and Lashford Lane).
- 5.5.18. Nonetheless, BBOWT have identified that dog walking, dogs off leads, dog fouling and scaring of livestock do contribute to management difficulties on nature reserves including those at Cothill Fen. They have expressed an opinion regarding the site allocation at Dalton Barracks that "signage and fencing have limited effects on deterring people and...[we] are unconvinced that increased visitor numbers will be able to be fully mitigated through management." Therefore, mitigation for recreational pressure on the SAC from development at Dalton Barracks will depend on the "quantum of development, the masterplanning, the creation of green infrastructure links, and the design of the space." BBOWT have expressed a willingness to assist in the masterplanning process, and it is recommended that partnership working should take place in order to provide confidence that the delivery of the allocation is able to avoid likely significant effects on Cothill Fen SAC through increased recreational pressure.
- 5.5.19. New development at Dalton Barracks (Core Policies 4a, 8a and 8b) and South East of Marcham (Core Policies 4a and 8a) should be required to provide details, in line with LPP1 CP45 (Green Infrastructure), of how the project will deliver accessible natural greenspace, or where this is not possible, how it will contribute to "the delivery of new Green Infrastructure and/or the improvement of existing assets" Such greenspace will provide added confidence that residents of the development can be recreationally self-sufficient without needing to place an undue burden on the few parts of Cothill Fen SAC that are potentially vulnerable to a significant increase in recreation. Given the proximity of the Dalton Barracks site to the SAC it will also be a useful precaution that any green infrastructure delivery or contribution fulfils the criterion of "at least one accessible 20 hectare site within two kilometres of home" and that this be in addition to Cothill Fen SAC.
- 5.5.20. Core Policy 8b does provide details of project-specific measures that will aid in mitigating any potential effects of development at Dalton barracks on the SAC. These include:

- The Council will continue to work with...Natural England and other relevant stakeholders to prepare a comprehensive development framework for the site;
- The development is in accordance with and makes the necessary contributions to a comprehensive landscape plan for the whole site, including the provision of a Country Park of at least 80 hectares; and
- In considering proposals for new development and redevelopment it should be demonstrated that there would be no adverse impact on Cothill Fen SAC and protection for the SSSI located to the west of the site.
- 5.5.21. The most stringent standards applied by Natural England (relating to housing in the vicinity of the Thames Basin Heaths SPA) to the provision of Strategic Alternative Natural Greenspace (SANG)²⁵ are:
 - "Where mitigation is provided in the form of SANG, the following standards and arrangements will apply:
 - A minimum of 8 hectares of SANG land (after discounting to account for current access and capacity) should be provided per 1,000 new occupants."
- 5.5.22. Over the Plan period, the Dalton Barracks site allocation would be expected to provide 1,200 new dwellings, which based on an average household size of 2.3 persons²⁶ would be expected to attract 2,760 new residents. This would then lead to an expectation of a need for SANG of at least 22ha. Natural England guidance would suggest that SANG of such size would be valid for deflecting recreational pressure from development up to 5km away. It is therefore likely that, coupled with effective site management, the provision of a country park of at least 80ha will be able to incorporate sufficient areas of SANG to deflect users of Dalton Barracks from Cothill Fen SAC. In so saying, it should be made clear that the SANG area and location is not the only consideration, the SANG must also be of a nature that is likely to attract visitors to utilise it rather than the nearby SAC. In this case, it must therefore create a feeling for users of being in rural, undisturbed countryside, and be suitable for walking and dog walking.

Other Plans and Projects

- Although there will be population increases in neighbouring districts (currently committed or projected as 22,840 new dwellings in Cherwell, 9,132 in Oxford, 17,050 in South Oxfordshire, 10,500 in West Oxfordshire, 22,000 in Swindon, 8,400 in the Cotswold District, 10,500 in West Berkshire, and 920 in the Marlborough Area of Wiltshire) these all lie well outside the probable core recreational catchment of the SAC²⁷. The VoWH LPP1 has allocated a strategic housing delivery target of 12,495 new dwellings. 1,000 new dwellings north and north-west of Abingdon-on-Thames were included in this apportionment, and these also lie within 2km of Cothill Fen SAC. However these developments would lie east of the A34, and the LPP1 has been subject to HRA where it was concluded that the allocations were unlikely to contribute to significant numbers of visitors to the SAC, being of sufficient distance away that alternative and more easily accessible SANG would be more likely to be utilised.
- 5.5.24. In consultation on the Local Plan 2031 Part 1, Natural England requested in their consultation response of 17/06/10 on the previous versions of the Core

²⁵ file:///C:/Users/37105gd/Downloads/Thames_Basin_Heaths_Special_Protection_Area_Strategy_2009_-_2016.pdf

²⁶ https://www.ons.gov.uk/.../populationandhouseholdestimatesfortheunitedkingdom/20...

²⁷ Figures subject to change based on emerging Local Plans/ Core Strategies, and emerging Oxfordshire SHMA.

Strategy that they would like to see that adequate green infrastructure is provided with all of the new development sites in line with Accessible Natural Greenspace Standards (ANGSt) to ensure that this is readily accessible for residents close to their homes.

- 5.5.25. Policy 35 within the LPP1 (Green Infrastructure) does state that "proposals for new development must provide adequate Green Infrastructure in line with Accessible Natural Greenspace Standards (ANGSt). Applications must be accompanied by a statement demonstrating that they have taken into account the relationship of the proposed development to existing Green Infrastructure and how this will be retained and enhanced..."
- 5.5.26. The council has produced a Green Infrastructure Audit which includes an assessment against relevant ANGst standards. The audit identifies a deficit which will be addressed through a forthcoming county-wide GI Strategy. The supporting text to LPP1 Core Policy 45 does indicate that the Council is working with partners (including statutory agencies) in order to produce a Green Infrastructure Strategy. The Council are currently working in partnership with South Oxfordshire to facilitate the production of a joint GI strategy alongside publication of the VoWH LPP2.
- 5.5.27. In the context of this GI strategy it will be important for development proposals at Dalton Barracks and at South East of Marcham to deliver greenspace planning that integrates with strategic greenspace provision, including that for development north of Abingdon-on-Thames. It will need to be demonstrated that sufficient provision and location of greenspace can be delivered to effectively deflect recreational pressure away from Cothill Fen SAC. The greenspace provision should take into account Natural England guidance on the size and proximity of SANG in relation to new development and European sites.

Conclusion

5.5.28. In conclusion it is possible that additional housing at locations in proximity to Cothill Fen SAC could, prior to mitigation, lead to likely significant adverse effects on the SAC through recreational pressure. However, development at Dalton Barracks and South East of Marcham may be deliverable provided that proposals are able to demonstrate through project-level HRA that pathways of impact can be avoided or mitigated.

6. Hackpen Hill SAC

6.1 Introduction

- 6.1.1. This unimproved chalk grassland site lies on the Middle Chalk and has all aspects and a wide range of slope-gradients represented. It has well-drained, silty soils of the Wantage 1 Series, with the thinner soils of the upper slopes containing a high proportion of large chalk nodules.
- 6.1.2. Hackpen Hill has slopes with a wide variety of aspect and gradient. Most of the grassland is dominated by red fescue Festuca rubra, but this is replaced by upright brome Bromus erectus on some middle and lower slopes. The herb flora includes horseshoe vetch Hippocrepis comosa, common rockrose Helianthemum nummularium, dwarf thistle Cirsium acaule, autumn gentian Gentianella amarella, fragrant orchid Gymnadenia conopsea and frog orchid Coeloglossum viride. An enclosed, ungrazed strip on Hackpen Down contains hawthorns and elder scrub, interspersed with upright brome grassland and herbs including sainfoin Onobrychis viciifolia and basil thyme Acinos arvensis.
- 6.1.3. Hackpen Hill SAC lies around 4km to the south-west of Wantage, within the Vale of White Horse district.

6.2 Features of European Interest

- 6.2.1. The site is designated as a SAC for its:
 - Dry grasslands and scrublands on chalk or limestone
 - Early gentian

6.3 Condition Assessment

- 6.3.1. The Conservation Objectives for the European interests on the SSSI are, subject to natural changes:
 - to maintain²⁸, in favourable condition, the habitats of European importance.
- 6.3.2. During the most recent Condition Assessment process (May 2008), the site was in favourable condition.
- 6.3.3. From examination of the UK Air Pollution System (www.apis.ac.uk) it can be seen (Table 4) that the SAC is currently suffering from poor air quality. Hackpen Hill SAC currently exceeds the minimum critical load for nitrogen deposition.
- 6.3.4. The Site Improvement Plan for Hackpen Hill²⁹ indicates that no current issues affecting the Natura 2000 feature(s) have been identified.

²⁸ maintenance implies restoration if the feature is not currently in favourable condition

²⁹ http://publications.naturalengland.org.uk/publication/5938642669273088

6.4 Key Environmental Conditions

- 6.4.1. This site is a well-drained hill and therefore water resource and water quality issues are not relevant as key environmental conditions. The key environmental conditions that support the features of European interest are:
 - Appropriate management: grazing.
 - Minimal air pollution.
 - Absence of direct fertilisation.

6.5 Potential Effects of the Plan

- 6.5.1. Two potential effects of the LPP2 upon the SAC have been identified:
 - Recreational pressure
 - Air quality

Recreational Pressure

- 6.5.2. The HRA of the Local Plan 2031 Part 1 was able to conclude no likely significant effect on Hackpen Hill SAC through recreational pressure.
- 6.5.3. The site is managed by cattle grazing. The site contains features that would be susceptible to increased recreational impact through direct fertilisation (dog fouling) and possibly via trampling. However, excessive rabbit grazing is currently more of a risk than trampling. Small-scale scattered erosion (as might arise from limited off-track movement) is not a negative impact since it creates niches for colonisation by early gentian, horseshoe vetch etc.
- 6.5.4. In the absence of specific data regarding the recreational catchment of Hackpen Hill SAC or the recreational behaviour of local residents regarding this type of site, we have taken as a proxy the figure of 4-5km which has been identified as the core recreational catchment for a wide range of other European sites.
- 6.5.5. Using this distance, Wantage is the only large settlement that lies within relatively close proximity to the SAC. However, although the settlement lies just within 5km of the SAC as the crow flies (as does the development North West of Grove), it is a considerably longer distance by road. Moreover, the closest area where people can park to access the site is on the Ridgeway at Sparsholt Firs. but this is over 600m from the SAC and requires traversing the ridgeway and a muddy footpath. This again naturally limits the accessibility of the site. There is only informal off road parking here which would accommodate approximately 30 cars. Hackpen Hill SAC is a site that is visited for its own intrinsic features by people (including holidaymakers) undertaking substantial walks cross-country, rather than being used as a convenient piece of local greenspace for dog walking etc. by large numbers of residents from nearby towns. In practice therefore, it is very likely that the majority of regular local resident visitors derive from the small settlements very close to the SAC. In addition, the number of available parking spaces inherently limits the number of vehicle-based visitors who can use the site; given the distances involved, visitors deriving from Wantage are bound to arrive at site by car. Given this, the delivery of dwellings at a distance greater than 5km from the SAC would be likely to have a very limited effect on actual regular visitor activity within the SAC.

Other Plans and Projects

6.5.6. Although there will be population increases in neighbouring districts (currently committed or projected as 22,840 new dwellings in Cherwell, 9,132 in Oxford, 17,050 in South Oxfordshire, up to 10,500 in West Oxfordshire, 22,000 in Swindon, 8,400 in the Cotswold District and 920 in the Marlborough Area of Wiltshire) these all lie well outside the probable core recreational catchment of the SAC30. West Berkshire, where 10,500 new dwellings are allocated under their Core Strategy, does lie within 5km of the SAC, however, no major settlements occur within this distance.

Air Pollution

- 6.5.7. The HRA of the Local Plan 2031 Part 1 was able to conclude no likely significant effect on Hackpen Hill SAC through reduced air quality.
- 6.5.8. The site is sensitive to air pollution, and modelling results suggest that the SAC is currently experiencing deposition rates exceeding the 'critical load' of this habitat for nitrogen deposition.
- 6.5.9. The closest road to the SAC is the B4001, but this lies 300m from the site at its closest, which is outside the distance from which vehicle exhaust emissions may be contributing to local nitrogen deposition. Coupled with the minor nature of this road and the fact that the SAC is physically situated above the road which will further limit the dispersal of pollution, it is highly unlikely that any increases in traffic flows resulting from development proposed in this Local Plan Part 2 document would have a significant effect upon the qualifying interest of the SAC as a consequence of air pollution. As previously stated in 6.5.5 the closest housing site is North West of Grove.
- 6.5.10. No avoidance or mitigation measures are therefore required with regards to air quality impacts of the Local Plan Part 2 Submission document on Hackpen Hill SAC. No 'in combination' assessment is required since local air quality from road traffic has been ruled out as an impact pathway.

Conclusion

6.5.11. Issues of recreational pressure and air quality have been considered in relation to impacts of the Local Plan 2031 Part 2 document on the Hackpen Hill SAC. It is possible to conclude that likely significant effects will not arise on the Hackpen Hill SAC as a result of development within the Vale of White Horse District under the Local Plan Part 2.

³⁰ Figures subject to change based on emerging Local Plans/ Core Strategies, and emerging Oxfordshire SHMA.

7. Little Wittenham SAC

7.1 Introduction

- 7.1.1. This site supports one of the largest known breeding populations of great crested newt *Triturus cristatus* in the UK. The site also supports an outstanding breeding assemblage of amphibians, which include smooth newt, common frogs and common toads, and of dragonflies and damselflies.
- 7.1.2. The calcareous flushes in the woodland have extensive deposits of tufa and support a specialized invertebrate fauna which includes a number of rare species. These include the soldier flies *Oxycera analis* and *O. pardalina*.
- 7.1.3. The woodland ponds and streams support a wide diversity of dragonflies and damselflies. A total of 16 species are known to breed on the site including the brown hawker *Aeshna grandis*, migrant hawker *A. mixta*, emperor dragonfly *Anax imperator* and ruddy darter *Sympetrum sanguineum*.
- 7.1.4. Additional aquatic habitat is provided by a backwater of the River Thames which provides suitable conditions for the white-legged damselfly *Platycnemis pennipes*, club-tailed dragonfly *Gomphus vulgatissimus* and red-eyed damselfly *Erythromma najas*. The associated riverine woodland supports the Loddon lily *Leucojum aestivum*.
- 7.1.5. The nationally scarce plant greater dodder *Cuscuta europaea* is regularly seen growing parasitically on nettle *Urtica dioica* alongside the River Thames.
- 7.1.6. The site is approximately 6km south-east of Abingdon-on-Thames, less than 4km from Didcot, and less than 3km from the district boundary.

7.2 Features of European Interest

- 7.2.1. The site is designated as a SAC for its:
 - Great crested newt populations.

7.3 Condition Assessment

- 7.3.1. The Conservation Objectives for the European interests on the SSSI are, subject to natural changes:
 - to maintain³¹, in favourable condition, the species of European importance.
- 7.3.2. During the most recent Condition Assessment process (October 2010), the entire site was in favourable condition.
- 7.3.3. From examination of the UK Air Pollution System (www.apis.ac.uk) it can be seen (Table 4) that the SAC is currently suffering from poor air quality. Little Wittenham SAC currently exceeds the minimum critical load for nitrogen deposition.
- 7.3.4. The Site Improvement Plan for Little Wittenham³² indicates the following threats that, at the least, are identified as requiring investigation:
 - Invasive species; and

³¹ maintenance implies restoration if the feature is not currently in favourable condition

³² http://publications.naturalengland.org.uk/publication/6567758347108352

Public access and disturbance.

7.4 Key Environmental Conditions

- 7.4.1. The key conditions that support the features of European interest are:
 - Suitable foraging and refuge habitat within 500m of the pond.
 - Relatively unpolluted water of roughly neutral pH.
 - Some ponds deep enough to retain water throughout February to August at least one year in every three.
 - In a wider context, great crested newts require good connectivity of landscape features (ponds, hedges etc) as they often live as metapopulations in a number of ponds.

7.5 Potential Effects of the Plan

7.5.1. Recreational pressure has been discounted as an impact pathway as the site is several km from any developments proposed under the VoWH LPP2. Great crested newts are not particularly sensitive to recreational pressure. Natural England considered that 100% of the site was in favourable condition in 2010. The Earth Trust manages public access to limit access to the SAC and directs visitors instead to the Wittenham Clumps and other land within its ownership. Water resource impacts have been discounted because there is not abstraction for the Public Water Supply in Vale of White Horse from the Little Wittenham pools. Air quality has been discounted because no significant roads lie within 200m of the SAC. Little Wittenham SAC is sensitive to water quality, as it relies on unpolluted water. As it lies adjacent to the River Thames, any pollution events upstream could affect the integrity of the site if flooding is possible. The upstream Thames forms the eastern boundary of the Vale of White Horse, and flows past Abingdon-on-Thames and Oxford. However, the LPP2 does not propose any site allocations or areas of search whereby surface water pollution into the Thames flowing past the SAC is a realistic risk.

7.6 Conclusion

7.6.1. It is possible to conclude that likely significant effects on the Little Wittenham SAC as a result of development within the Vale of White Horse District under the LPP2 documents will not occur.

8. Oxford Meadows SAC

8.1 Introduction

- 8.1.1. Port Meadow is a classic site for studying the effects of grazing on plant communities. The site consists of a series of neutral grasslands situated in the Thames floodplain. Despite the generally low species-diversity of Port Meadow compared with adjoining hay fields a total of 178 flowering plants have been recorded. These include the Red Data Book species creeping marshwort *Apium repens*, for which Port Meadow is now one of only two sites in Britain.
- 8.1.2. Wolvercote Meadows, bordering the River Thames consists of unimproved and semi-improved neutral grassland that continues to be managed traditionally for hay and pasture and support a rich flora. Pixey and Yarnton Meads are unimproved floodplain meadows on alluvium over calcareous gravel on the first terrace bordering the River Thames and are internationally renowned. They are amongst the best remaining examples of neutral grassland in lowland England. Cassington Meadows are a cluster of neutral hay meadows and fen, which are surviving remnants of semi-natural vegetation in an area now characterised by intensive arable farming and gravel extraction. Oxford Meadows SAC is adjacent to the north-eastern boundary of Vale of White Horse district.

8.2 Features of European Interest

- 8.2.1. The site is designated as a SAC for its:
 - Lowland hay meadows
 - Creeping marshwort

8.3 Condition Assessment

- 8.3.1. The Conservation Objectives for the European interests on the SSSI are, subject to natural changes:
 - to maintain³³, in favourable condition, the habitats and species, of European importance.
- 8.3.2. During the most recent Condition Assessment process, all of the site was in favourable condition.
- 8.3.3. From examination of the UK Air Pollution System (www.apis.ac.uk) it can be seen (Table 4) that the SAC is not currently suffering from poor air quality.
- 8.3.4. The Site Improvement Plan for Oxford Meadows³⁴ indicates the following threats that, at the least, are identified as requiring investigation:
 - Hydrological changes; and
 - Invasive species.
- 8.3.5. The Site Improvement Plan does not specifically identify recreational pressure or air quality as a significant current or expected future threat; although that does not mean that no risk is presented via either pathway. However, they are clearly not the main focus of concern.

Prepared for: Vale of White Horse DC

³³ maintenance implies restoration if the feature is not currently in favourable condition

³⁴ http://publications.naturalengland.org.uk/publication/4942743310696448

8.4 Key Environmental Conditions

- 8.4.1. The key conditions that support the features of European interest are:
 - Maintenance of traditional hay cut.
 - Maintenance of light aftermath grazing.
 - Minimal air pollution.
 - · Absence of direct fertilisation.
 - Balanced hydrological regime –alteration to adjacent rivers may alter flooding regime and reduce botanical diversity.
 - Absence of excessive nutrient enrichment of floodwaters

8.5 Potential Effects of the Plan

8.5.1. Three potential effects of the LPP2 document upon the SAC have been identified.

Recreational Pressure

- 8.5.2. The site contains features that would be susceptible to increased recreational impact through direct fertilisation (dog fouling) and possibly via trampling. According to the HRA of the Cherwell Core Strategy 'Oxford Meadows SAC is a popular place for walking, particularly for residents of and visitors to Oxford'35. A visitor survey undertaken during October 2011 by Oxford City Council to inform the Oxford Sites and Housing DPD identified that over 80% of visitors to the SAC live within 5km of the site. The majority of respondents (82%) indicated that they were residents of Oxford with only 4% being resident in other parts of Oxfordshire. Those settlements within Vale of White Horse from which visitors originated were Kennington, Botley, North Hinksey and Wytham. However, considerably less than 4% of visitors to the SAC derived from these settlements. It is clear from this survey that visitor pressure on the SAC stems almost entirely from Oxford, with other settlements making a negligible contribution.
- 8.5.3. Moreover, the distance between even the closest housing proposed in the Vale of White Horse Local Plan 2031 Part 2 and the Oxford Meadows SAC is in excess of 5km. As such, it is considered that visitors from the housing locations outlined in the LPP2 are unlikely to significantly contribute to recreational pressure at the site.
- 8.5.4. LPP1 Core Policy 45 (Green Infrastructure) does state that "proposals for new development must provide adequate Green Infrastructure in line with Accessible Natural Greenspace Standards (ANGSt). Applications must be accompanied by a statement demonstrating that they have taken into account the relationship of the proposed development to existing Green Infrastructure and how this will be retained and enhanced..."
- 8.5.5. The Council has produced a Green Infrastructure Audit which includes an assessment against relevant ANGst standards. The audit identifies a deficit which will be addressed through a GI Strategy produced by VoWH and South Oxfordshire, and which will be published alongside the VoWH LPP2.
- 8.5.6. No specific 'in combination assessment' is required since the visitor survey on which this analysis is based took account of all sources of visitor origin for the

Prepared for: Vale of White Horse DC

³⁵ http://www.cherwell.gov.uk/media/pdf/o/5/Habitats Regulations Assessment (Stage 1) of Options for Growth - Consultation on Directions of Grow.pdf

SAC and the preceding analysis does consider impacts from Vale of White Horse within the context of those from Oxford City.

Air Quality

- 8.5.7. The increase in development proposed within the VoWH LPP1 and LPP2 is likely to result in increased car use on roads that pass within 200m of the SAC (namely the A34 and A40), notably as a consequence of housing and business development. It is reasonable to assume that the increased population (both residential and business) will lead to increased vehicle movements. When coupled with the new homes identified for the local authorities surrounding the Vale of White Horse, there is an even greater likelihood of an increase in traffic movements along the A34 and A40 which run adjacent to the Oxford Meadows SAC.
- 8.5.8. Air quality effects as a result of new development on Oxford Meadows SAC is an issue that is now being considered as a wider, strategic, cross-boundary issue in an initiative being led by the Oxfordshire Planning Policy Group. Preliminary findings appear to indicate that it will be necessary for new individual developments leading to greater than 500 AADT on the A34 or A40 to demonstrate that they will not lead to likely significant effects on Oxford Meadows SAC.
- 8.5.9. At the time of the LPP1 the HRA stated that "In various air quality assessments undertaken for this Local Plan before it was determined to assess the issue strategically across all Oxfordshire local authorities an extreme figure of 26,949 dwellings in Vale of White Horse was used to calculate an extreme worst case air quality situation." 26,949 dwellings exceeds commitments within the LPP1 and LPP2, Even in this circumstance the change in nitrogen deposition within 200m of the roadside due to Local Plan-related traffic was considered effectively inconsequential." These calculations assumed improvements in background nitrogen deposition rates and vehicle emissions in our future baseline, and the Oxfordshire Planning Policy Group has also done this.
- 8.5.10. Collaborative working to investigate air quality strategically has already commenced under the auspices of the Oxfordshire Planning Policy Group.
- 8.5.11. The LPP1 Core Policy 34 (A34 Strategy) indicates that the Council will "continue to work with the Highways Agency, Oxfordshire County Council and other partners to develop an air quality monitoring framework associated with the A34 within the Vale of White Horse District to monitor any impact on the Oxford Meadows SAC." In making these assessments the critical load for the relevant habitat should be used as the target for assessment.
- 8.5.12. Until recently, the first important step in determine effects of increased road traffic on SACs was to determine whether the Local Plan growth is likely to result in a change in flows of more than 1000 AADT on this stretch of road compared to the future baseline without the Local Plan, as the DMRB method specifically scopes out impacts if the change in flows is less than 1000 AADT. However, a recent High Court judgement in respect of effects of transport generated air quality changes on Ashdown Forest SAC³⁶ means that the 1000 AADT figure is no longer likely to be sufficiently precautionary in case of challenge.
- 8.5.13. Dialogue with Natural England has led to the shared view that once the Oxfordshire local authorities are in a position to determine the overall levels and locations of growth that would result from Local Plans, then it would be sensible to undertake a combined transport and air quality modelling assessment based

³⁶ http://www.bailii.org/ew/cases/EWHC/Admin/2017/351.html

on latest technical guidance and baseline information available at that point. Cherwell Council are currently at the Proposed Submission stage of a Partial Review of their Local Plan Part 1 that will potentially add 4,400 new dwellings to their existing commitment. South Oxfordshire Council are currently at the Publication stage of their Local Plan. West Oxfordshire have submitted their Local Plan.

- 8.5.14. Notwithstanding the recommendations emerging from the Oxfordshire Planning Policy Group that relate to delivery of individual projects contributing to increased traffic flows on the A34 and A40, and the above considerations, then it is considered that the mitigation and monitoring approaches accepted at the time of adoption of the LPP1 remain sufficient to ensure confidence that delivery of the VoWH LPP2 will not lead to likely significant effects on Oxford Meadows SAC.
- 8.5.15. As a precaution in the absence of the outcomes of the detailed strategic study it was considered appropriate during the HRA of the LPP1 to identify measures that would address an air quality issue if one was identified 'in combination' with other projects and plans (particularly the aforementioned Local Plans of surrounding authorities). To do this, the approach to addressing air quality in the Thames Basin Heaths area, as set out in the Local Authority Core Strategies/Local Plans and their HRAs (and which was agreed with Natural England) have been drawn upon.
- 8.5.16. In consultation on the Thames Basin Heaths Core Strategies/Local Plans Natural England referred to the West London Air Quality Best Practice Guide for Air Quality and Transport, as a source of appropriate mitigation measures that could be included in Core Strategies:
- 8.5.17. That report identifies four broad types of mitigation measure:
 - Behavioural measures and modal shift reducing the amount of traffic overall;
 - Traffic management modifying traffic behaviour to control where emissions are generated;
 - Emissions reduction at source reducing the emissions level per vehicle;
 and
 - Roadside barriers reducing the impact on the public of emissions.
- 8.5.18. Measures introduced into the Local Plan 2031 Part 1 cover the first two of these categories (emissions reductions per vehicle and roadside barriers being outside the remit of local planning policy). The Local Plan 2031 Part 1 already contains a range of transport measures designed to reduce congestion (which causes reductions in air quality) and increase use of more sustainable forms of transport such as buses and bicycles:
 - CP7 (Providing Supporting Infrastructure and Services) commits to partnership working with adjoining authorities and relevant stakeholders, in order to ensure sufficient and timely provision of infrastructure to support development. Such measures may include infrastructure to improve traffic flows and traffic management.
 - CP46 (Conservation and Improvement of Biodiversity) commits to a general protection of nature conservation, including European sites.
 - In particular, CP33 (Promoting Sustainable Transport and Accessibility) aims to:
 - o support a modal shift toward public transport, cycling and walking

- improve air quality through improvements to the transport network
- require transport assessments and travel plans for relevant developments
- promote electronic communications.
- CP35 (Promoting Public Transport, Cycling and Walking) reinforces the approaches outlined in CP33.
- At a project-specific level, CP43 (Natural Resources) commits to new development proposals "causing no deterioration and, where possible, achieving improvements in air quality."
- 8.5.19. The LPP2 supports the above policies by including a Development Policy 15 (Transport Assessments and Travel Plans) that will ensure new development takes into account the measures listed in the LPP1.
- 8.5.20. For those sustainable transport measures which are available at the strategic planning level, it is not possible to predict in advance the precise quantum of improvement that can be delivered by a given mitigation measure due to both the novel nature of the mitigation tools available and the limitations of the science. Vegetative changes that theory identifies as being likely to result from changes (either negative or positive) in atmospheric nitrogen deposition can fail to appear in practice since they are relatively subtle and can be totally offset by management regime. Moreover, it is rarely possible to separate the effects of atmospheric nitrogen deposition and other causes, or to separate the effects of atmospheric nitrogen deposition arising from vehicle exhausts from those arising from other sources (e.g. agriculture). For example, a policy to 'require developers to produce travel plans indicating that they have maximised opportunities for sustainable transport' may prove effective in practice, but cannot be predictively linked to a specific scale of improvement of air quality.
- 8.5.21. It is therefore important that where air quality problems are identified there is also a mechanism established to monitor the effectiveness of the measures adopted (using the critical load/level as a monitoring target against which the success or failure of mitigation measures can be evaluated) and amend them as required. If a qualitative effect attributable to air quality was confirmed, then this would trigger the introduction of further mitigation measures proven to be effective in such situations. These could include management initiatives to improve the vegetative quality of other parts of the SAC further from the roadside or to counter any additional growth of vegetation close to the roadside, roadside barriers, reallocation of road space (high occupancy vehicle lanes), rerouting of heavy goods and older vehicles, traffic management and calming measures, or measures to change vehicle speeds on the A34 and/or A40 which would also affect emissions. Exactly which measures would be most appropriate would need to be determined at the time (if required at all) and therefore the Local Plan should not commit to specific initiatives at this stage.
- 8.5.22. This is in line with the precautionary principle as set out in EC Guidance³⁷ on its use:

'If a preliminary scientific evaluation shows that there are reasonable grounds for concern that a particular activity might lead to damaging effects on the environment, or on human, animal or plant health, which would be inconsistent with the protection normally afforded to these within the European Community, the Precautionary Principle is triggered.

3.

³⁷ European Commission (2000): Communication from the Commission on the use of the Precautionary Principle.

Decision-makers then have to determine what action to take. They should take account of the potential consequences of taking no action, the uncertainties inherent in the scientific evaluation, and they should consult interested parties on the possible ways of managing the risk. Measures should be proportionate to the level of risk, and to the desired level of protection. They should be provisional in nature pending the availability of more reliable scientific data.

Action is then undertaken to obtain further information enabling a more objective assessment of the risk. The measures taken to manage the risk should be maintained so long as the scientific information remains inconclusive and the risk unacceptable'.

8.5.23. While not mitigation in itself, monitoring is an essential factor when dealing with an issue such as air quality which has a high degree of uncertainty, since it will enable the effectiveness of air quality improvement measures to be evaluated and amended over the Local Plan period.

Other Plans and Projects

- 8.5.24. There will be population increases in neighbouring districts (currently committed or projected to be up to 22,840 new dwellings in Cherwell, 9,132 in Oxford, 17,050 in South Oxfordshire, up to 10,500 in West Oxfordshire, 22,000 in Swindon, 8,400 in the Cotswold District, 10,500 in West Berkshire, and 920 in the Marlborough Area of Wiltshire)³⁸. Development of new housing in adjacent local authorities combined with development under VoWH LPP1 and LPP2 is likely to lead to increased road transport on the A34 and A40 that pass through, or within 200m of, Oxford Meadows SAC. The Oxfordshire Planning Policy Group strategic study into effects of new development on air quality at Oxford Meadows SAC will lead to strategic approaches toward mitigation for any effects on the SAC. Until such point as the conclusions are taken forward to apply to strategic development across Oxfordshire and beyond it is considered that the modelling of air quality effects on the SAC from strategic planning within VoWH, and associated mitigation approaches remain a robust approach to ensuring no likely significant adverse effects on the SAC.
- 8.5.25. Core Policy 16b sets out Principles associated with any future development at Didcot Garden Town. This location, in combination with other development within the Vale and in the wider area has the potential to contribute to increased pressure on Oxford Meadows SAC through reduced air quality resulting from increased traffic utilizing the A34. However, it is noted that further details will be included in a future DPD and SPD relating specifically to this development, and at this point it will be appropriate to consider the HRA implications of this in combination with other plans and projects.

Water Quality

- 8.5.26. The LPP1 sets a need for 20,560 new dwellings to be delivered over the lifetime of the Local Plan (to 2031), with 12,495 to be delivered through strategic allocations and a further 1,000 to be determined, potentially through the LPP2. At present the draft LPP2 document includes options to deliver the remaining needs for the district and also to meet the agreed apportionment of un-met housing need for Oxford City, which is 2,200 dwellings.
- 8.5.27. Waste water treatment facilities and sewage treatment works will need to be able to cope with increased capacity as a result of new development. In terms of the protection of the SAC it is important to avoid pollution of the River Thames. The Environment Agency (2006), based on proposed housing

³⁸ Figures subject to change based on emerging Local Plans/ Core Strategies, and emerging Oxfordshire SHMA.

allocations at the time, did not highlight requirements for any new infrastructure to meet forecast demands for increases in housing development of 11,560 new dwellings under the South East Plan within the Vale of White Horse District, although phosphorous levels in discharge from the Abingdon-on-Thames STW needed to be reduced.

- 8.5.28. The capacity of existing STWs to accommodate increased growth within VoWH under LPP1 was assessed as part of a Water Cycle Study³⁹. This identified that in respect to WwTW capacity:
 - This has been assessed at each of the WwTWs planned to receive additional flows. Drayton, Faringdon, Kingston Bagpuize, Oxford and Shrivenham WwTWs are particular constrained as upgrades would be required by 2021 to enable them to accommodate expected growth without failing their consents.
 - Virtually all of the larger site allocations would require upgrading of existing or new sewerage systems to be provided, therefore phasing within developments and within settlements may need to be considered carefully.
- 8.5.29. Inevitably development proposed under the LPP2 will add to the requirements for WwTW capacity to be met. The Council have commissioned an updated Water Cycle Study as part of the process of delivering the LPP2. A draft report has been prepared from this study and it is possible to conclude that Oxford Meadows SAC is upstream of any WwTWs with constrained headroom, whilst the two WwTW that do discharge upstream of the SAC (Farringdon 11.5km upstream and Shrivenham 0.9km upstream) were assessed to have headroom. Therefore WwTW capacity will not lead to likely significant effects on the SAC through reduction in water quality.
- 8.5.30. In their consultation response of 17/06/10 Natural England commented that a balanced hydrological regime is a key condition for this SAC. Therefore Natural England required a measure within Local Plan 2031 Part 1 policy that would ensure the protection of water quality in existing watercourses (particularly the River Thames). The following policies were included and should ensure that this is achieved with developments under the LPP1 and LPP2 taken into account:
 - CP5 (Providing Supporting Infrastructure and Services) states that "all new development will be required to provide, in a timely manner, the onsite and, where appropriate, off-site infrastructure requirements necessary for the development to be sustainably accommodated." The policy also commits to partnership working with adjoining authorities and stakeholders such as the Environment Agency to ensure appropriate and timely infrastructure provision.
 - CP32 (Flood Risk) includes a commitment to incorporate sustainable drainage systems or techniques to limit surface run-off from development.
 - CP33 (Promoting Sustainable Transport and Accessibility) commits to new development proposals "causing no deterioration and, where possible, achieving improvements in water quality."

Other Plans and Projects

Prepared for: Vale of White Horse DC

³⁹ Vale of White Horse District Council – Water Cycle Study Phase 1 Study (November 2014). JBA Consulting.

8.5.31. The recommendations of the VoWH WCS incorporated into policy within the LPP1 (particularly CP43: Natural Resources) will ensure that development within VoWH will not contribute to adverse effects on the Oxford Meadows SAC through reduction in water quality.

Conclusions

- 8.5.32. Issues of recreational pressure and water quality have been considered in relation to impacts of the LPP2 on the Oxford Meadows SAC. It is possible to conclude that likely significant effects on the Oxford Meadows SAC as a result of development under the Vale of White Horse LPP2 will not occur as a result of pathways of impact from recreational pressure, either alone, or in combination with other plans and projects. Effects of water quality on Oxford Meadows SAC are considered unlikely to occur, given the policy commitments in the Local Plan 2031 Part 1, informed by a Water Cycle Study, to provision of adequate infrastructure to accompany new development. This conclusion has been reaffirmed through the outcomes of an updated Water Cycle Study currently commissioned.
- 8.5.33. It is considered likely that housing across Oxfordshire will result in an increase in nitrogen deposition and NOx concentration within a small part of the Oxford Meadows SAC as it lies adjacent to the A34 and A40. The Oxfordshire authorities are undertaking strategic studies to investigate transport scenarios and air quality effects within the SAC adjacent to the A34 and A40, which will in turn inform specific mitigation interventions. As a precaution, until that study is completed, it has been assumed in this analysis that an air quality effect may exist and appropriate plan-level measures to address the issue (as accepted for other local authorities) have been identified and are reflected in the Local Plan 2031 Part 1 which would enable a conclusion of no adverse effect to be reached (as has been the case in the Thames Basin Heaths area) for the allocations and policies contained within the Local Plan Part 2.

9. Conclusion

- 9.1.1. The LPP1 Submission version allocates 20,560 new dwellings to be delivered over the lifetime of the Local Plan (to 2031), with 12,495 to be delivered through strategic allocations and a further 1,000 to be determined, potentially through the LPP2. The LPP2 allocates sites to deliver the remaining needs for the district and also to meet the agreed apportionment of un-met housing need for Oxford City, which is 2,200 dwellings.
- 9.1.2. It is not considered that any of the DM policies contained within the LPP2 would lead to likely significant effects on European sites.
- 9.1.3. The following site allocations contained within Core Policies 4a, 8a and 8b were screened in for further consideration for potential to lead to adverse effects on European sites.
- 9.1.4. New development at Dalton Barracks or South East of Marcham should be required to provide details, in line with LPP1 CP45 (Green Infrastructure), of how the project will deliver accessible natural greenspace, or where this is not possible, how it will contribute to "the delivery of new Green Infrastructure and/or the improvement of existing assets". Such greenspace will provide added confidence that residents of the development can be recreationally self-sufficient without needing to place an undue burden on the few parts of Cothill Fen SAC that are potentially vulnerable to a significant increase in recreation. Given the proximity of the Dalton Barracks site to the SAC it will also be a useful precaution that any green infrastructure delivery or contribution fulfils the criterion of "at least one accessible 20 hectare site within two kilometres of home" and that this be in addition to Cothill Fen SAC. Core Policy 8b does provide details of project-specific measures that will aid in mitigating any potential effects of development at Dalton barracks on the SAC, including outline provision for a Country Park of at least 80 hectares. BBOWT have expressed a willingness to assist in the masterplanning process, and it is recommended that partnership working should take place in order to provide confidence that the delivery of the allocation is able to avoid likely significant effects on Cothill Fen SAC through increased recreational pressure.
- 9.1.5. Studies undertaken specifically to inform planning for development on Dalton Barracks have demonstrated that it is very unlikely that surface or shallow subsurface flows from the development footprint would occur into the catchment of the SAC and nearby SSSIs within the same catchment⁴⁰. Surface water flows from the proposed development were modelled and it was found that "the majority of surface flow would drain towards the Wildmoor Brook in an easterly to southerly direction." No flows were found to occur in the direction of the SAC. It was also determined that it is very unlikely for groundwater from the development site to interact with the Cothill Fen designated areas. The report states that "it can still be determined that it is very unlikely for groundwater from the development site to interact with the Dry Sandford Pit or Cothill Fen designated areas. This is due to the fact that these designated areas at a higher elevation than the majority of the development site and due to the lateral distance between these designated areas and the development area."
- 9.1.6. There is an expectation that significant increases in vehicular movements within 200m of Cothill Fen SAC are unlikely, and it is therefore considered unlikely that any air quality impact on Cothill Fen will arise. However, it has been confirmed

⁴⁰ Dalton Barracks SSSI Hydrological Assessment (January 2017) . Carter Jonas.

that project-level transport data will be generated and incorporated into wider growth models that will allow a conclusion as to whether increases in AADT will necessitate air quality calculations to assess the potential for likely significant effects on Cothill Fen as a result of Dalton Barracks development, both alone and in combination with other plans and projects. It is anticipated that this data will be available and subject to analysis prior to the LPP2 being subject to Examination in Public. Natural England has confirmed that they are accepting of this approach.

- 9.1.7. It is considered likely that housing across Oxfordshire will result in an increase in nitrogen deposition and NOx concentration within a small part of the Oxford Meadows SAC as it lies adjacent to the A34 and A40. The Oxfordshire authorities are undertaking strategic studies to investigate transport scenarios and air quality effects within the SAC adjacent to the A34 and A40, which will in turn inform specific mitigation interventions. As a precaution, until that study is completed, it has been assumed in this analysis that an air quality effect may exist and appropriate plan-level measures to address the issue (as accepted for other local authorities) have been identified and are reflected in the Local Plan Part 1 which would enable a conclusion of no adverse effect to be reached (as has been the case in the Thames Basin Heaths area) for the allocations and policies contained within the Local Plan Part 2.
- 9.1.8. Core Policy 16b sets out Principles associated with any future development at Didcot Garden Town. This location, in combination with other development within the Vale and in the wider area has the potential to contribute to increased pressure on Oxford Meadows SAC through reduced air quality resulting from increased traffic utilizing the A34. However, it is noted that further details will be included in a future DPD and SPD relating specifically to this development, and at this point it will be appropriate to consider the HRA implications of this in combination with other plans and projects.
- 9.1.9. Effects of water quality on Oxford Meadows SAC are considered unlikely to occur, given the policy commitments in the Local Plan Part 1, informed by a Water Cycle Study, to provision of adequate infrastructure to accompany new development. This conclusion has been reaffirmed through the outcomes of an updated Water Cycle Study currently commissioned.
- 9.1.10. It is concluded that, given the incorporation of the above recommendations and subject to development of strategic air quality studies relating to Oxford Meadows SAC, the LPP2 will not lead to likely significant effects on European sites either alone, or in combination with other plans and projects.